Archaeological Excavations at the Little John Site (KdVo-6), Southwest Yukon Territory, Canada - 2010



Submitted to White River First Nation Yukon Heritage Branch Archaeological Survey of Canada Northern Research Institute of Yukon College

Norman Alexander Easton Anthropologist Yukon College Whitehorse, Yukon Territory, Canada

Scottie Creek Culture History Project Research Manuscript 2011-03 Northern Research Institute, Whitehorse, Yukon (July 2011)

AKNOWLEDGEMENTS

The 2010 activities of the Scottie Creek Culture History Project were financially supported by the White River First Nation of Beaver Creek, School for Liberal Arts, Yukon College, credit and non-credit participants in Anthropology 225 – Field Methods in Subarctic Archaeology and Ethnography, The Northern Research Institute at Yukon College, Northway, Tetlin, and Tanacross Native Villages of Alaska, Tanana Chiefs Conference, Alaska, Westmark Hotel – Beaver Creek, 1202 Motor Inn of Beaver Creek, and me.

Fieldworkers included

- Credit Undergraduate students in ANTH 225: John Grieve and Amy Krull (University of Victoria, BC), MacKenzie Erskine (U of Wisconsin, Madison), Sarah Huq and Christopher McMillan (Grand Prairie, AB), Pawel Wojtowicz (Gdansk, Poland), Robert Hoskins, Alyssa Money, and Gladis Rubio (U of Southern Florida), Whitney Sutterly (California).
- Credit Graduate Students with approval of their committees: Michael Grooms (PhD program, Dept of Anthropology, U of New Mexico, Supervisor Dr. E James Dixon) and Nicolena Berry (M.A. program, Department of Anthropology, U of Southern California Fullerton, Supervisor Dr. Steven James).
- Research Interns / Volunteers: Robert Power (Belfast, Ireland), Joseph Easton (Vancouver, B.C.), Margo MacKay (Anchorage, AK), Brooke Nall and Owen Marcotte (Seatlle, WA), Nick Jarmain (UNM)
- White River First Nation Youth: Chelsea Johnny, Trudy Brown, Eldred Johnny, Eddie Johnny, Tamika Johnny



Figure 1. 2010 Field Crew Members traveling at their own risk.

As in the past the *Dineh* of the Borderlands region welcomed my students and I with unstinting generosity and love and I thank them all for their continued support of our work in their lands. In particular Chief David Johnny of the White River First Nation, Elders Darlene Northway, Martha Sam, Avis Sam, Ada Gallen, Louis Frank, Jenny Sanford, Joseph Tommy Johnny, Kenny Thomas, and Danny Thomas, as well as Ruth Johnny, Marilyn Sanford, Angela and Robert Lee Demit all provided meaningful instructions in the *Dineh Way* and provided gifts of the land and their time to their *Noogli* visitors.



Ts'inni Cho.

Norman Alexander Easton / Ts'ogot Gaay

Front Cover Photo: 2010 Field School Members excavating on the West Lobe. Unless otherwise indicated, all photos and illustrations are © N. A. Easton

LIST OF CONTENTS

SUMMARY OF ACTIVITIES	8
REGIONAL CONTEXT OF THE AREA OF STUDY	_ 13
GLACIAL HISTORY AND PALEOECOLOGY OF THE STUDY REGION	_ 13
CONTEMPORARY ENVIRONMENTAL ECOLOGY OF THE STUDY REGION	_ 18
REGIONAL ARCHAELOGICAL SEQUENCES	20
Discussion of Southwest Yukon Sequence	28
The Archaeological Sequence of Eastern Beringia (Central Alaska and Northwest Yukon)	30
Comparative Discussion of the Interior Southeastern Beringian Archaeological Sequence	38
Archaeological Sites within the Borderlands Region	40
2010 INVESTIGATIONS AT THE LITTLE JOHN SITE (KdVo-6)	_ 44
LOCATION OF THE LITTLE JOHN SITE	_ 44
HISTORY AND METHODS OF INVESTIGATIONS AT THE LITTLE JOHN SITE	_ 46
GENERAL STRATIGRAPHY AT THE LITTLE JOHN SITE	_ 52
RADIOCARBON DATES AT KdVo-6	_ 58
SUMMARY OF RECOVERED FAUNA	_ 60
SUMMARY OF FEATURES FROM THE LITTLE JOHN SITE, 2010	64
SUMMARY DESCRIPTION OF SELECTED LITHIC ARTIFACTS FROM THE LITTLE	
JOHN SITE, 2010	_ 71
Bifaces	71
Microblade Technology	78
Large Blade or Blade-Like Lithic Artifacts	
Scrapers	03 03
Pebble / Cobble Tools – Hammer Stones / Choppers / Split Pebbles / Anvils / Scraper Planes	
Historic Remains	
CONCLUDING REMARKS	 99
DEFEDENCES	100
	100

LIST OF TABLES

Table 1. Summary of 2010 Artifacts, KdVo-6 (n = 1108)	10
Table 2. Summary of 2010 Artifacts by Level and Type, KdVo6	10
Table 3. Summary of 2010 Recovered Fauna, KdVo6	11
Table 4. Canadian Archaeological Sites of the Yukon - Alaska Borderlands	42
Table 5. Radio Carbon Dates from the Little John Site	60
Table 6. Summary of Recovered Fauna by Level, KdVo6-2010	61
Table 7. Count / Percentage of Recovered Fauna, All Units, KdVo6-2010	

Table 8. KdVo6 - 2010 Archaeological Features by Unit and Stratum	64
Table 9. Summary of Recovered Artifacts by Type and Stratum, KdVo6-2010	71
Table 10. Raw Material and Metric Characteristics of Bifaces, KdVo6-2010	71
Table 11. Raw Material and Metric Characteristics of Microblades, KdVo6-2010	79
Table 12. Large Blade Raw Material and Metrics, KdVo6-2010	81
Table 13. Raw Material and Metric Characteristics of Scrapers, KdVo6-2010	83

LIST OF FIGURES

Figure 1. 2010 Field Crew Members traveling at their own risk	2
Figure 2. Chief David Johnny and Mackenzie Erskine at Ts'oogot Gaay fish camp	8
Figure 3. Excavated Units, KdVo6, West Lobe	9
Figure 4. Excavated Units, KdVo6, East Lobe	9
Figure 5. Bessie Sam Johnny, Norm Easton, Wilfred Chasse, and Blake	. 11
Figure 6. Pleistocene Glacial Limits of the Southwest Yukon (prepared by the Yukon Geologi	ical
Survey based on most recent fieldwork in the region).	. 13
Figure 7. Distribution of the White River Ash fall, c. 1,900 and 1,250 years ago	. 16
Figure 8. Leek'ath Niik Village, Middle Scottie Creek.	. 17
Figure 9. Late Pleistocene - Early Holocene Archaeological Sites of the Western Subarctic	. 21
Figure 10. Little Arm Phase Artifacts	
Figure 11. Annie Lake Points	. 24
Figure 12. Taye Lake Phase Artifacts - Points, Bifaces, and Burins	. 25
Figure 13. Taye Lake Phase Artifacts - Scrapers, Bone Points, and Net Weight	
Figure 14. Aishihik Phase Artifacts.	. 27
Figure 15. Technological Sequences for Southwest Yukon	. 28
Figure 16. Chindadn ("Ancestor") points from Healy Lake.	
Figure 17. Dry Creek, Component I, Nenana Complex	. 31
Figure 18. Chindadn Bifaces of the Tanana Valley: Top - Healy Lake Chindadn, Middle - Sw	an
Point CZ 3, Bottom - Broken Mammoth CZ 3	
Figure 19. Yubetsu Microblade Core Production on a Biface	. 34
Figure 20. Late Pleistocene - Early Holocene Culture History of Interior Alaska Proposed by	
Holmes (2008)	. 35
Figure 21. Microblade Technology from Component II (Denali Complex), Dry Creek Site	. 36
Figure 22. Bifaces from Component II (Denali Complex), Dry Creek site	. 37
Figure 23. General Location of the Little John Site, Yukon Territory, Canada	. 44
Figure 24. Aerial view of the Little John Site from the South	. 45
Figure 25. Aerial view of the Little John site from the West.	. 45
Figure 26. Aerial view of the Little John site from the Southwest	. 46
Figure 27. Location of Excavation Units at the Little John Site, 2002-2010	. 47
Figure 28. Representative Stratigraphic Profile, West Lobe.	
Figure 29. Representative Stratigraphic Profile, East Lobe	. 53
Figure 30. Stratigraphic "Zones" of KdVo-6.	
Figure 31. The Road Trench from the South and Detail of Paleosol complex at the North end	of
the Road Trench	
Figure 32. Detail of organic paleosol below massive loess, north end of Road Trench	. 55
Figure 33. Unit N17W11 SW showing separation of Paleosol Complex strata.	. 56

Figure 34. Wood Fragments in N18 W11. L: SW Corner of Unit. R: Detail of Wood Fragments.	
57	
Figure 35. Selected Radiocarbon Dates at KdVo-6	
Figure 36. Culturally modified Bison spp. verterbrae remains in situ, loess below paleosol	,
stratum, dated to 12020 radiocarbon years or c. 14,000 calendar years before present 58)
Figure 37. Proximal Innominate (illium) of Wapitti dated to 10960 +/_ 30 RCYBP - 12885 +/-	
91 Cal YBP from Loess below Paleosol, N13W02 – Fa 2006-41 (n.b. number in photo is	
field number)	ļ
Figure 38. Examples of Fauna Remains from Upper Levels, KdVo6-2010. L: Fa10-75-79; R:	
Fa10-95-99	
Figure 39. Bison Metapoidal from N19W12, LbPC at 79 cm below surface	
Figure 40. KdVo6: Fa10-12, Medial Aves Long Bone Fragment, N15W12, P4	
Figure 41. KdVo6: Fa10-40 - Fa10-44, Bird Bone Fragments from Unit N19W08, PC3 - P4 63	
Figure 42. Vertical Plan of KdVo6 - Feature 10-11, Log Cache / Cabin, NE Site Quadrant 65	
Figure 43. Horizontal Plan, KdVo-6 Feature 2010-01 Historic Planks, S13W14	
Figure 44. Oblique Vertical Photo, KdVo-6 Feature 2010-01 Historic Planks, S13W14	
Figure 45. KdVo-6, Feature 2010-02, Pebble / Cobble Complex, S14W14, B1 Stratum	
Figure 46. Overview - Feature 2010-19, Hearth in N15W11SE (L unit), Upper Paleosol (P2)	,
from the North)
Figure 47. Unit View - Feature 2010-19, Hearth in N15W11SE, Upper Paleosol (P2), from the	,
North)
Figure 48. Detail View - Feature 2010-19, Hearth in N15W11SE, Upper Paleosol (P2), from the	、
North	,
-	、
Middle Paleosol Complex (P3), from the North	
Figure 50. KdVo6 Feature 2010-20, Oblique View, Cobble and Pebble Concentration, N15W12,	
Middle Paleosol Complex (P3)	
Figure 52. KdVo6:2661, Proximal Biface Fragment, S12W19 B2.	
Figure 53. KdVo6:2709 Complete Corner Notched Biface, S16W15, B2	
Figure 54. KdVo6:2784, Biface Fragment, S14W14, Loess level.	
Figure 55. KdVo6: 2921, Broken Biface, S14W18, Loess Stratum.	
Figure 56. KdVo6: 2921, Bloken Blace, 514W18, Locss Stratum	
Figure 57. L: KdVo6:2697. Asymmetrical Biface on Brown Chert, N01W09, B2 Stratum	
Figure 58. KdVo6:2716 Contracting Stemmed Biface on Chert, S13W14, B2 Stratum	
Figure 59. KdVo6:2775, Distal Biface Fragment, S11W13, B2 Stratum	
Figure 60. KdVo6:2618, Obsidian Biface Fragment from Unit S13W14, B1 Stratum	
Figure 61. KdVo6:2706, Obsidian Biface Fragment from Unit	
Figure 62. KdVo6:2773 / 2774, Refitted Complete Obsidian Biface, S16W15, B2 Stratum 78	
Figure 63. Microblade Distribution in B2 Stratum, SW Quadrant (West Lobe), KdVo-6–2010. 79	
Figure 64. Selected Microblade Fragments, KdV06-2010. L-R: 2633, 2858, 2640	
Figure 65. Selected Microblades, KdVo-6-2010. L-R: 2633, 2721, 2915	
Figure 66. KdVo6:2568 Microblade Core Fragment / Tablet, S14W14, B2 Stratum	
Figure 67. KdVo6:2590, Obsidian Blade, S12W19, Base of B2 Stratum	
Figure 68. KdVo6:2703, Retouched Jasper Blade, S13W13, Loess Stratum	
Figure 69. KdVo6:2845, Blade-like Flake on Chert, S12W13, B2 Stratum	
Figure 70. KdVo6:2607, Scraper / Plane on Obsidian Flake Core, Unit S16W17, B2 Straum 84	

Figure 71. KdV	06:2705, Obsidian Multi-Scraper, S16W15, Low B2 / Loess	34
Figure 72. KdVo	06:2159 (Top R) and KdV06:2165, S15 W16	35
Figure 73. KdV	06:2636, End Scraper on Dark Brown Chert, S13W14, B2 Stratum 8	36
Figure 74. KdVo	06:2672, End Scraper on Jasper Flake, S14W13, B2 Stratum	36
Figure 75. KdVo	06: 2711/2841/2710, Large Side Scraper on Basalt Blade-like Flake, S13W13,	
	um (West Lobe)	
Figure 76. KdV	06:2615 in situ, Vertically Inclined from Loess into B2	37
	06:2567, Edge Modified Flake on Grey Chert, S14W14, B2 Stratum 8	
Figure 78. KdV	06:2596, Edge Modified Flake on Grey Chert, S12W19, B2 Stratum 8	39
Figure 79. Edge	Modified Flakes, L: KdVo6:2730, S13W19, B2 R: KdVo6:2899, N9W9, B2 . 8	39
Figure 80. KdV	06:2878, Unifacial Retouched Flake, S15W13, B2 Stratum) 0
Figure 81. KdVo	06:2656, Spall on Grey Chert, S14W13, B2 Stratum	90
Figure 82. KdV	06:2837, Basalt Lot of Debitage Waste Flakes, S13W13, B2 Stratum) 1
Figure 83. KdV	06:2815, Obsidian Thinning Flake, S11W13, Loess Stratum) 1
Figure 84. KdV	06:2972, Lot of Grey Chert Flakes, S16W15, Loess Stratum) 1
Figure 85. KdVo	06:2973, Lot of Basalt Flakes, S16W15, Loess Stratum) 2
Figure 86. KdV	o6 Flakes from the East Lobe Paleosol Complex Strata, N15W2 (3114 - 15, 311	7
Figure 87. KdV	06:2548 Cobble Hammer Stone, S14W14, B1 Stratum9) 4
Figure 88. KdV	06:2550, Cobble Hammer Stone, S14W14, B1 Stratum9) 4
Figure 89. KdV	06:2554, Cobble Anvil / Hammer Stone, S14W14, B1 Stratum) 4
Figure 90. KdV	06:2555, Cobble Hammer Stone / Boiling Stone, S14W14, B1 Stratum) 5
Figure 91. KdVo	06:2556, Cobble Anvil / Hammer Stone, S14W14, B1 Stratum) 5
Figure 92. KdV	o6:3047, Anvil Stone / Boiling Stone, N19W12, B2 Stratum) 5
Figure 93. KdV	o6:3048, Cobble Anvil / Boiling Stone, N19W12, B2 Stratum) 6
Figure 94. KdV	o6:3049, Cobble Hammer / Anvil Stone, N19W12, B2 Stratum) 6
Figure 95. KdV	06:3050, Pebble Hammer / Boiling Stone, N19W12, B2 Stratum) 6
Figure 96. KdV	06:3051, Cobble Hammer / Boiling Stone, N19W12, B2 Stratum) 7
Figure 97. KdV	06:3052, Pebble Hammer / Boiling Stone, N19W12, B2 Stratum) 7
Figure 98. KdV	06:2648, Hammer Stone, S13W14, Loess Stratum) 8
Figure 99. KdV	o6: 2649, 2650, 2651, Hammer / Anvil / Boiling Stones, S13W14, Loess Stratu	m
Figure 100. KdV	Vo6-2010 Historic Remains) 9

Print Appendices

- 1. 2010 Recovered Artifacts, KdVo6 by Unit, Level, Type, and Material
- 2. 2010 Artifact Catalogue, KdVo6
- 3. 2010 Recovered Fauna, KdVo6 by Unit, Level, Order
- 4. 2010 Fauna Catalogue, KdVo6
- 5. 2010 Related Publications / Presentations

2008 Excavations at the Little John Site (KdVo-6), Southwest Yukon Territory, Canada

SUMMARY OF ACTIVITIES



Figure 2. Chief David Johnny and Mackenzie Erskine at Ts'oogot Gaay fish camp.

With the permission and support of the White River First Nation, archaeological and ethnographic research was undertaken under the direction of Norman Alexander Easton between June and August, 2010 in the region about Beaver Creek, Yukon Territory.

. Principal activities in 2010 included:

- Continued excavation of KdVo-6, The Little John Site
- Training of ten full-credit field school students for six weeks, two Graduate student participants, five student interns, and five WRFN youth workers.

Major Results of this fieldwork included:

• Excavation of 32 one metre units indicated in blue in Figures 3 and 4 below.

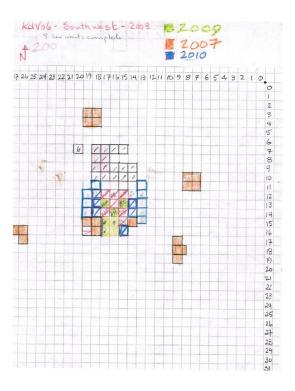


Figure 3. Excavated Units, KdVo6, West Lobe

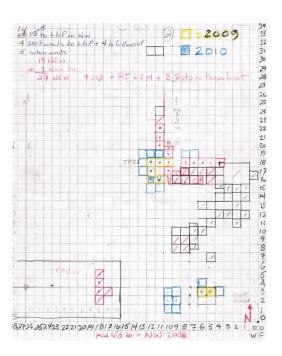


Figure 4. Excavated Units, KdVo6, East Lobe

• Recovery of 1108 additional artifacts from the Little John site, summarized in Tables 1 and 2, below.

Туре	Count	Percent
Biface	13	1.17%
Blade	4	0.36%
Microblade	18	1.62%
Microblade Core	1	0.09%
Core Tablet	3	0.27%
Scraper	10	0.90%
Bone Tool	1	0.09%
Flakes	872	78.70%
Hammerstone	33	2.98%
Cobble / Pebble	113	10.20%
Fire Altered	18	1.62%
Historic	14	1.26%
Other	8	0.72%
Grand Total	1108	100.00%

Table 1. Summar	y of 2010 Artifacts,	KdVo-6 (n = 1108)
-----------------	----------------------	-------------------

Site	(All)]									
Site Quad	(All)										
Summary	Level O/A	B1	Ash	B2	WL Loess	EL Loess	PSC	PbL	Other	Grand Total	%
Artifact Type	(1794)3-(24.04	4214400000	0.0000000000000000000000000000000000000	61000000							
Biface	0	0	0	11	2	0	0	0	0	13	1.17%
Blade	0	0	0	3	1	0	0	0	0	4	0.36%
Microblade	0	1	2	14	1	0	0	0	0	18	1.62%
Microblade Core	0	0	0	1	0	0	0	0	0	1	0.09%
Core Tablet	0	0	0	3	0	0	0	0	0	3	0.27%
Scraper	0	1	0	7	2	0	0	0	0	10	0.90%
Bone Tool	1	0	0	0	0	0	0	0	0	1	0.09%
Flakes	9	19	11	682	107	3	20	16	2	872	78.70%
Hammerstone	0	7	0	4	17	0	3	0	0	33	2.98%
Cobble / Pebble	23	4	2	31	3	1	29	6	0	113	10.20%
Fire Altered	0	2	1	10	3	0	0	0	0	18	1.62%
historic	10	2	0	0	0	0	1	0	1	14	1.26%
Other	0	1	0	7	0	0	0	0	0	8	0.72%
Grand Total	43	37	16	773	136	4	53	22	3	1108	100%

• Recovery of 150 additional faunal remains summarized in Table 3, below.

Summary	Level							
Fauna	O/A	B1	Ash	B2	PSC	LbPSC	Grand Total	Percentage
Bison	0	0	0	0	10	2	12	8.00%
Caribou	0	0	0	0	3	0	3	2.00%
Pig	1	0	0	0	0	0	1	0.67%
Indeterminate								89.33%
Mammal	0	1	0	0	2	6	9	6.00%
Small Mammal	44	11	5	35	1	1	97	64.67%
Med Mammal	1	0	0	0	5	1	7	4.67%
Large Mammal	0	0	0	0	1	2	3	2.00%
Bird	1	0	0	0	11	1	13	8.67%
Med Bird	0	0	0	0	1	0	1	0.67%
Indeterminate	0	0	0	0	4	0	4	2.67%
Grand Total	47	12	5	35	38	13	150	100%

Table 3. Summary of 2010 Recovered Fauna, KdVo6

- Additional infrastructure (boardwalks, stairways) was added to the Little John site with the support of material supplied by Joe Young of Young's Timber, Tok, AK.
- Finally, we were graced with the opportunity to host the marriage of Bessie Sam Johnny and Wilfred Chasse at the Little John site. "I'm starting a new generation of my people," Bessie explained to me, "and I think I should do this surrounded by my ancestors." The day was an unforgettable event, attended by over a hundred relations and friends of the couple, and a remarkable testimony to the continued importance of the Little John site in the contemporary life of the White River First Nation.



Figure 5. Bessie Sam Johnny, Norm Easton, Wilfred Chasse, and Blake.

- At the request of Bob Sattler of the Tanana Chiefs Conference, we undertook an archaeological survey of a Native Allotment at Healy Lake, AK, identifying a new 13,100 occupation on the allotment at the Linda Point Site (see Sattler, Gillespie, Easton, and Grooms, 2011 and accompanying PDF of our PowerPoint presentation in the Appendix).
- Six public presentations related to the project were delivered in the past year (Alaska Anthropological Association (2 papers), Whitehorse Lions Club, Yukon College, University of British Columbia, and Simon Fraser University).
- Two chapters summarizing lithics and fauna recovered from Little John were published in the most recent synthesis of Beringian archaeology (Easton, et al. 2011; Yesner et al. 2011). Three papers (on obsidian sourcing, place names, and the ethnographic construction of ethnic boundaries and borders) are in development.

REGIONAL CONTEXT OF THE AREA OF STUDY

GLACIAL HISTORY AND PALEOECOLOGY OF THE STUDY REGION

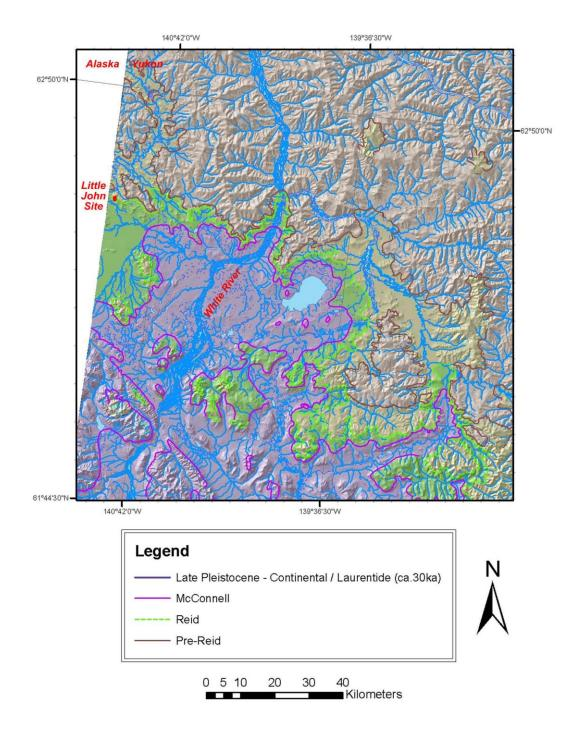


Figure 6. Pleistocene Glacial Limits of the Southwest Yukon (prepared by the Yukon Geological Survey based on most recent fieldwork in the region).

Pleistocene glacial advances in the Mirror Creek and adjacent Tanana valleys were thin piedmont glaciers extending from the Nutzotin – Wrangell – St. Elias Mountain chain, which rise about forty kilometers to the southwest of the site. The Little John site lies at the edge of the maximum extent of the Mirror Creek glacial advance (corresponding to the central Yukon's Reid and North American Illinoian glacial events), variously dated to the Late Illinoian – MIS 6, c. 14,000 BP (Bostock 1965; Krinsley 1965) or the Early Wisconsin – MIS 4, c. 70,000 BP (Denton 1974; Hughes et al. 1989).

However the Late Wisconsin advance of glacial ice, identified locally as the McCauley glacial advance (corresponding to the central Yukon's McConnell and the North American Wisconsin glacial periods), ended at McCauley Ridge, some fifty kilometers to the southeast, and began a rapid recession at about 13500 BP; by 11000 BP the region was ice-free to at least the White River, some 150 kilometers to the southeast (Rampton 1971).

Thus, the Little John Site lies within the ice free lands of Beringia. Paleontological data compliments the geological evidence. This includes a fragment of ivory from a scatter of this material found eroding from the hillside across the highway from the Little John site, which has been AMS dated to 38160 +/- 310 RCYBP; presumably it is from *Mammuthus*, although we have not undertaken any DNA analysis to confirm this. However, combined with the recovery of additional Pleistocene fauna in the area representing specimens of *Bison*, *Equus*, *Mammuthus*, *Rangifer*, and possibly *Saiga*, including an *Equus lambei* specimen, recovered about two km from the site, which has been radiocarbon dated to 20660 +/- 100 RCYBP (Beta 70102; MacIntosh 1997:84), these non-cultural fauna confirm that the area about the Little John site supported a range of mega-fauna during the mid to late Wisconsin glacial period from at least 38,000 years ago.

Several palaeo-ecological studies have been carried out in the region, which allow us to reconstruct the local post-glacial environmental history of the past 13,000 years or so. Rampton (1971b) analyzed sediments from Antifreeze Pond, just south of Beaver Creek, while MacIntosh (1997) examined sediments from "Daylight Coming Out" Lake (Upper Tanana = *Yikahh Männ'*) just north of Beaver Creek and the uppermost lake on the Little Scottie Creek drainage, and "Island" Lake (Upper Tanana = *Cha'atxaa Männ'*), which lies just over the Alaska border and drains into Big Scottie Creek via Desper Creek. The results of these two studies were in general

agreement, differing slightly in some aspects of dating and environmental indicators. In combination they present us with the following palaeo-environmental reconstruction:

Herb-Tundra Steppe Zone

The late glacial environment of between 13,500 to 11,000 years ago was dominated by grasses (*Gramineae*), sage (*Artemisia spp.*), willow (*Salix spp.*) and sedges (*Cyperaceae*), equivalent to that of the predominantly herbaceous tundra steppe zone proposed for much of eastern Beringia at the end of the Wisconsin glaciation.¹ MacIntosh estimates minimum July temperatures of five degrees Celsius.

Birch Rise

The period between 11,000 and 8,000 years ago is marked by a significant (up to seventyfive percent of the pollen record) increase in birch (*Betula spp.* - predominantly dwarf birch -*Betula pumila* var. *glandulifera*), with a slow decline in the levels of *Artemisia*. These data suggest a continuing warming climate to at least a minimum mean July temperature of nine degrees Celsius. A rise in aquatic plants and algae is also noticeable in the pollen record, suggesting increased moisture and precipitation, as well as a general reduction in erosion and accompanying stabilization of the landscape.

Spruce Rise

This is a relatively short period, which is marked by the first appearance of spruce (*Picea spp.*) in the region. It is also one which different localities present different time depths. Rampton's estimates for Antifreeze Pond place the onset of spruce at about 8,700 years ago; MacIntosh's data from *Yihkah Männ'* place it at between 7,400 and 8,400 years ago. Birch and willows retain the high values of the previous period however, while other taxa are greatly reduced. The presence of spruce suggests a minimum mean July temperature of thirteen degrees Celsius.

Spruce Zone

After about 7,500 years ago, spruce becomes predominant within the pollen record in the region, with an accompanying dramatic decrease in the presence of birch and willow. Sphagnum pollen also rises noticeably, with a corresponding decrease in aquatic species. These data suggest at least maintenance of minimum mean July temperatures of thirteen degrees Celsius.

¹ There is not unanimous agreement on Wisconsinan Beringian environments, but I follow the position set out by Guthrie (1990) on the matter, which argues for a productive "mammoth steppe".

Alder Zone

A rise in alder (*Alnus spp*.) is found at about 5,400 years ago at *Yihkah Männ'*, and 5,600 at Antifreeze Pond; both suggest an increase in relative moisture in the region at about this time to about present levels. Both Rampton and MacIntosh interpret their data as indicating the onset of an environment generally similar to that of today, with the exception of a gradual rise in mean annual July temperatures to its contemporary level of about twelve degrees Celsius.

It was during this last period that the region experienced the ash fall from two major volcanic eruptions near Mounts Churchill / Bona, near the headwaters of the White River. The figure below shows the limits of the two ash falls.

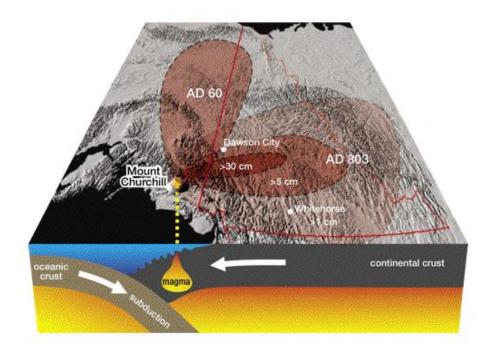


Figure 7. Distribution of the White River Ash fall, c. 1,900 and 1,250 years ago. (from Smith et al. 2004:28)

The first, smaller eruption occurred at about 1,900 years ago; the majority of ash was deposited northward from the eruption. The second, larger, eruption occurred at about 1,250 years ago; the ash fall from this eruption was carried eastward to beyond the Yukon - Northwest Territory border (Lerbekmo et al. 1975); more recent analysis of peat deposits has extended its distribution as far east as the shores of Great Slave Lake, 1300 km from the source. This

expanded distribution encompasses about 540,00 km², representing a tephra volume of 27 km² (Robinson 2001). The effect of these ash falls must have been significant for both the environment and the humans living in the region (Workman 1974). Moodie and Catchpole (1992), and others (Derry 1975, Ives 1990, 2003, Matson and Magne 2007), suggest that this may have been the impetus for the migration of the Athapaskan speaking ancestors of the Navaho and Apachean peoples into the American southwest desert lands. Ives (2003:267) notes that

the clear recognition of two separate White River events enhances the tie between Athapaskan language history and volcanic history. The north lobe White River event (ca. 1900 B.P.) corresponds in time with the intermontane and coastal migrations of the Pacific Coast Athapaskans that Krauss and Golla (1981) felt took place before 1,500 B.P., while the east lobe event corresponds with the divergence of Canadian and Apachean Athapaskans after about 1,200 B.P. It seems unlikely that these two episodes of languag divergence, in their correspondence with two volcanic events of stupendous ecological moment, would arise purely as a matter of coincidence.




Figure 8. Leek'ath Niik Village, Middle Scottie Creek.

Interestingly, Easton was told by several Upper Tanana Elders that the traditional village site of *Leek'ath Niik* / muddy water creek /, which lies on the eastern side of the middle Scottie Creek valley, was the location to which their ancestors retreated at the time of the eruption and subsequent ash fall - a time referred to in their oral history as the year of two winters.

After the last eruption about 1,200 years ago the region's environment has been relatively stable, although fluvial erosion and redeposition of sediments, as well as localized mass wasting of hillsides, continued.

CONTEMPORARY ENVIRONMENTAL ECOLOGY OF THE STUDY REGION

From a contemporary perspective, Oswald and Senyk's (1977) categorization of the eco-regions of the Yukon place the southwest Yukon and the adjacent Upper Tanana valley within the eastern portion of their "Wellesley Lake Eco-Region" (pp. 42-45; see also Smith et al. 2004).

The surface of the valley floors are characterized by extensive meandering streams across boggy, largely permafrost muskeg. Though technically discontinuous, permafrost is extensive and can reach as deep as thirty meters (Rampton 1980). Frozen ground features include fen polygons, stone nets, felsenmeer, solifluction lobes and stripes, and rock rivers.² Loess (wind blown) sediments and volcanic ash deposits, both of which can reach over 50 cm in depth, are also found throughout the region (Oswald and Senyk 1977).

Today the ground is covered with sphagnum mosses, sedges, blueberry, bearberry, Labrador tea, and is dotted with remnant oxbows and a plethora of small lakes ringed with willows. Black spruce bowers and scattered growth of dwarf birch, alder, and willow crowd any rise in the valley landscape, which are often elevated frost mounds, shading ground patches of cranberry and wild rose. The surrounding hillsides support alternating patches of white and black spruce, birch, alder, aspen, and poplar trees and a wide variety of shrubs, up to their low summits. Due to the near surface presence of permafrost, north-facing hillsides are predominantly black spruce. Many of these plants were and continue to be used by *Dineh* of the region (see Easton 2004b).

² All of these surficial features are directly related to permafrost conditions:

[•] Fen polygons are peatlands with slowly moving water above or below the surface, commonly supporting grasses, sedges, cottongrass, bulrushes, and reeds, on patterned ground, roughly polygonal in shape.

[•] Stone nets are characterized by fine-grained soils in the centre and coarse-grained, stony materials found on the rim of patterned ground intermediate between sorted circles and sorted polygons.

[•] Felsenmeers are chaotic assemblages of fractured rocks resulting from intensive frost shattering of jointed bedrock.

[•] Solifluction lobes and stripes are two forms of surficial sediment deposits which have resulted from the slow, gravitational downslope movement of saturated, unfrozen sediments moving as a viscous mass over a surface of frozen material (Oswald and Senyk 1977).

Despite the abundance of water in the region, the humidity is low. This is because the lowland bogs are more a function of the low relief and summer solar thaw of the fifty or so centimeters of soil above the permafrost than of precipitation, which averages only about 30cm per year. Seasonal variation in temperatures is extreme, ranging from -57 degrees Celsius or greater in the winter to the low 30s in the summer. The mean low temperature is -31 degrees Celsius in January, the mean high temperature is 12 degrees Celsius in July, and the annual mean temperature is -6 degrees Celsius. (The lowest recorded temperature for North America was recorded at nearby Snag, Yukon on 3 February 1947 of -62.8 degrees Celsius (-81 degrees Fahrenheit). Cloud coverage is relatively high, averaging overcast for 27% and broken for 30% of the year (Wahl et al. 1987).

The low mean temperatures combined with the low solar values associated with the high cloud cover, result in long winters with lakes and streams frozen from October to mid-May (Hosley 1981a). And while the depth of snow is never very deep, it can come as early as September and remain on the ground until May. As a result, the seasons of spring and fall are short, while the difference between winter and summer might best be summed up as frozen or wet.

In the present, the basin supports a wide range of fish species, large and small mammals, and is an important component of the interior western continental flyway; in Alaska the lower Chisana River basin is completely within the Tetlin National Wildlife Refuge, while the upper portion lies in Wrangell-St.Elias National Park and Preserve.

Dominant large mammals include moose (*Alces alces*), black and brown (grizzly) bear (*Ursus americanus* and *Ursus arctos*), mountain sheep (*Ovis dalli*), and caribou (*Rangifer tarandus*) of the Chisana and Forty-Mile C aribou Herds.

Furbearers include wolf (*Canis lupus*), lynx (*Lynx canadensis*), wolverine (*Gulo gulo*), beaver (*Castor canadensis*), muskrat (*Ondatra zibethica*), otter (*Lontra canadensis*), and the snowshoe hare (*Lepus americanus*).

Pre-eminent among the fish species are whitefish (*Coregonus sp.*), grayling (*Thymallus arcticus*), pike (*Esox lucius*), sucker (*Catostomus spp.*), and lingcod [burbot] (*Lota lota*). Salmon is also available to the region from fishing localities on the White and Yukon Rivers, as well as through reciprocity with relatives living in the Copper River watershed and in the Dawson region

(see Friend, et al. 2007, for a comprehensive survey of traditional and contemporary subsistence fishing in the upper Tanana River basin).

Like the plants, most all animals were integrated into Upper Tanana culture. All retain an important social and spiritual relationship to people - the *Dineh* culturally categorize animals as non-human persons with cognitive and moral purpose - and many were important components of the aboriginal technology and subsistence systems (see Nadasdy 2007; Easton 2008b).

REGIONAL ARCHAELOGICAL SEQUENCES

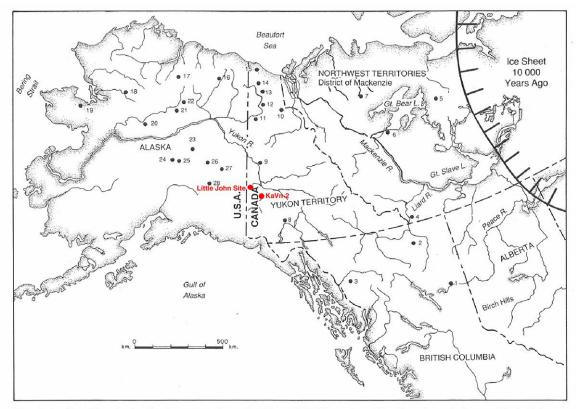
The ancient Beringian environment which prevailed in the Borderlands during the last glacial maximum, some 27,000 to 12,000 years ago during the late Pleistocene geological epoch, and the general environmental changes which occurred in the region over the past 11,000 years of the subsequent Holocene epoch was presented above. There is widespread agreement on the presence of human societies occupying eastern Beringia during the final millennia of the Pleistocene and the early Holocene Epochs. Currently there are two regional schemes that prevail in our understanding. The first is one that was developed to account for the prehistory of glaciated Yukon; the second is one that was developed to account for the prehistory of unglaciated eastern Beringia (central Alaska and western Yukon). In order to provide a larger context to the material recovered from the Little John site, I present first the northwestern Canadian (glaciated Yukon) archaeological sequence,³ followed by a presentation of the eastern Alaskan sequence, and then a comparative discussion of both archaeological sequences, which relates one to the other. Finally, I discuss specific archaeological sites within the local area of the Borderlands to contextualize the Little John site in a regional perspective.

From the pan-regional perspective of Northwestern North America, it is clear that there must be some technological and cultural relationship between the Alaskan and Yukon sequences. Indeed, the Little John site, along with others in the Borderlands area, are well placed geographically and chronologically to provide the archaeological data to link the two separate

³ I am leaving aside discussion of the proposed early (20,000 years +) cultural tradition based on a bone tool technology proposed by Jaques Cinq-Mars, and Richard Morlan (Cinq-Mars and Morlan 1982) for unglaciated northeastern Beringia in the Old Crow River Basin of northern Yukon. The archaeological evidence for this early culture is equivocal at best and not generally accepted by the majority of archaeologists, including myself. The demonstrable late Pleistocene – early Holocene (circa 11,000 years ago) microblade and burin component of the Blue Fish Caves assemblage in the Old Crow basin is variously assigned to the Paleo-Arctic, Denali, Beringian, or Dyuktai archaeological traditions which are discussed below (c.f. Fagan 1987:122-127; Dixon 1999:58-61).

sequences, which to date have been geographically separated by hundreds of kilometers and nationalist driven definitions.⁴

The Northwestern Canadian (Central Southwest Yukon) Archaeological Sequence



Map 4. Ancient Sites in the Northwestern Area, 11 500 to 7 000 Years Ago The sites shown belong to Clovis Palaeo-Indian, Palaeo-Arctic, and early Northern Cordilleran peoples. Microblade people of the Palaeo-Arctic tradition became established in Alaska around 10 700 years ago, and expanded eastwards, probably absorbing or displacing earlier inhabitants of the Cordilleran region.

- 1 Charlie Lake Cave, P-I
- Pink Mountain, P-I 2 Mount Edziza, obsidian 3
- source
- Fisherman Lake & 4
- Pointed Mountain, NC, P-A, HR
- Acasta Lake, NC 5
- Franklin Tanks, 6
- Gt. Bear R., HR
- Airport, NC
- 8 Canyon Creek, NC
- P-I & Moosehide 10 Rock River sites, NC 11 Bluefish Caves, P-I, P-A 12 Old Crow River Flats, P-I 13 Dog Creek, P-I 14 Kikavichik Ridge, P-I

Dawson placer mines,

- 15 Engigstiack, NC, HR
- 16 Putu, P-I
- 17 Mesa, NC

9

- 18 Onion Portage, P-A, HR
- 19 Trail Creek Caves, P-A 20 Batza Téna, obsidian source, P-I 21 Island, P-I, P-A 22 Girls' Hill, P-I 23 Campus, HR 24 Walker Road, P-I 25 Dry Creek, P-A 26 Broken Mammoth, P-A, NC 27 Healy Lake sites, NC, P-A 28 Tangle Lakes, P-A
- NC: Northern Cordilleran aroup HR: Siginificant in history of research

P-I: Palaeo-Indian

P-A: Palaeo-Arctic

Abbreviations

Figure 9. Late Pleistocene - Early Holocene Archaeological Sites of the Western Subarctic (from Clark 1991a)

⁴ Interestingly, Carlson (2007) goes even further, linking the early Borderlands archaeological culture with that of the early Northwest Coast.

The map above shows the general location of most western subarctic archaeological sites of the late Pleistocene and early Holocene (from as early as 14,000 years ago at the Swan Point [next to # 26, Broken Mammoth] and Little John sites to about 8,000 years ago). Based on current knowledge, the archaeological sequence for the glaciated Yukon first proposed by Workman (1978) has been refined by the recognition of a non-microblade Northern Cordilleran Tradition in the early Holocene (Clark 1983), a mid-Holocene "Annie Lake" technological complex of small, deeply concave-based lanceolate points (Greer 1993; Hare 1995), and the combining of Workman's Aishihik and Bennett Lake phases into a Late Prehistoric period. Each of these archaeological cultures are discussed in more detail below.

Northern Cordilleran Tradition

Lasting from at least 10,000 years ago to about 7,000 years ago, this tradition is characterized by large straight and round-based lanceolate point forms, large blades and flakes, and transverse notched burins. Significantly the assemblage lacks microblade technology (Clark 1983). The climate at this time shifted from the colder and dryer climate associated with the terminal glacial period to increasing warming throughout (from a mean July temperature of 5.5 to 7.2 degrees Celsius to 7.2 to 9.9 degrees Celsius), while the vegetation seems to have been dominated by shrub tundra. Representative site components of this tradition include the basal levels of the Canyon (JfVg-1) and Annie Lake (JcUr-3) sites, and the Moosehide (LaVk-2) site.

As discussed by Hare (1995), two possible sources for this tradition have been proposed. The first, following Clark (1983, 1992) is derived from populations of the Cordillera geophysical region, themselves derivative from late Paleoindian Plano peoples of the northern prairies, which co-existed with microblade making populations entering the Yukon from the northwest. However, Hare (1995:131) suggests that,

"given the broad morphological similarities between blades from Annie Lake and those for the 11,000 BP Nenana Complex (discussed below and Goebel et al. 1991) and the apparent dissimilarities with the Early prehistoric period, Clovis-like blades of northern Alberta (see Le Blanc and Wright 1990), it is unlikely that the Northern Cordilleran Tradition is derived from southern-based Plano influences. Instead, it is probable that the roots of Northern Cordilleran are to be found in the indigenous northwestern Paleoindian tradition"

which I take to mean the northern Brooks Range assemblages such as those found at Mesa (Kunz et al. 2003), Putu, Bedwell and Hilltop sites, and Spein Mountain in the lower

Kuskokwim River basin (Ackerman 2001), collectively grouped within the Mesa complex (Kunz and Reanier 1994; see also Hoffecker 2011).

Little Arm Phase or Northwest Microblade Tradition

Lasting from about 7,000 to 8,000 years ago to about 4,500 to 5,000 years ago, this tradition is characterized by composite tool production using small blades or microblades, multiple gravers and burins, round-based projectile points, and a variety of end and side scrapers (Workman 1978). The Little Arm site (JiVs-1) on Kluane Lake is the type site of this regional phase and sites of this type and period are found everywhere throughout the southwest Yukon, many of which might also include some notched points (although Workman, 1978, would disagree with including such sites on that basis). The climate during this time continued to become warmer than today's average temperatures, while the vegetation shifted from shrub tundra to a spruce forest ecosystem.

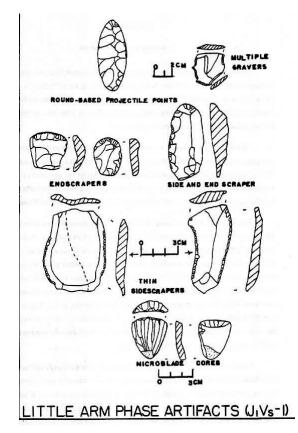


Figure 10. Little Arm Phase Artifacts

(from Workman 1978)

The Northwest Microblade Tradition (NWMt) as proposed by MacNeish (1964) included both wedge-shaped microblade cores and side notched points. It was seen by some as attempting to embrace far too many regional phases over too great a geographic area (from the Mackenzie River basin to Fairbanks) to have any great utility. More recently, its use has been resurrected by some in the Canadian northwest as representative of a merging of microblade technology diffused from Alaskan (and ultimately east Asian) origins and combined with the developing indigenous Yukon-Northwest Territories-based Northern Cordilleran tradition (Wright 1995; Clark et al. 1999). Clark et al. (1999:175) suggests that:

The genesis of the Northwest Microblade Tradition, at least its microblade industry and possibly also its burins, lies in the spread of Denali culture to the Yukon about 7,000 or 8,000 years ago [after deglaciation] and its further, later, spread into the District of Mackenzie and adjacent areas of British Columbia and Alberta [that] resulted in considerable heterogeneity. . . . The Northwest Microblade Tradition should be viewed as a frontier culture [in the Cordillera] vis-à-vis the Denali focal region.

Annie Lake Complex

Lasting from about 6,900 to about 2,900 years ago, this complex is characterized by projectile points - called Annie Lake Points - which are relatively small (3.5 to 4.25 cm), basally thinned (or "deeply concaved lanceolate" in Greer's (1993) morphological description), and additional lithics which are "characterized by thin, well made tools of high quality raw materials, with a debitage suggesting extensive curation and maintenance of tools (Hare 1995:132).



Figure 11. Annie Lake Points

(N. A. Easton)

To date these points have been exclusively located in the Southern Lakes region around Whitehorse, Yukon. The Annie Lake Complex is found stratigraphically above microbladebearing horizons of the NWMt and below Taye Lake Phase or Northern Archaic Tradition horizons. Temporally, however, it lies astride both the preceding and following tradition, leading Hare (1995:121-2) to suggest that it may represent "a small colonizing population . . . or, and perhaps more likely, the Annie Lake complex represents diffusion of early Northern Archaic traits into an indigenous microlithic tradition."

Taye Lake Phase or Northern Archaic Tradition or Middle Prehistoric Period

Lasting from about 4,500 to 5,000 years ago to about 1,250 years ago, this archaeological culture is characterized by the introduction of a variety of side-notched and stemmed spear and atlatl points (Anderson 1968a, 1968b; Workman 1978), a range of scraper forms, net weights, and a notable increase in the recovery of bone artifacts of a variety of functions (although this last attribute may be a function of preservation, and the percentages of bone artifacts within the entire assemblage is less than that found in the subsequent Late Prehistoric period). At some sites microblades are found as well (c.f. Clark et al. 1999). A cooling and moister climate begins this period, with a neo-glacial period at about 2,600 years ago, followed by a drier climate at its terminus. Vegetation was similar to that of today.

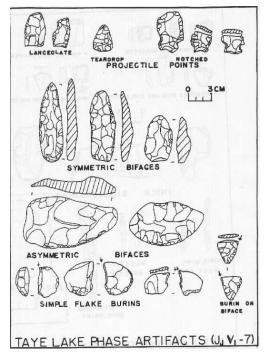


Figure 12. Taye Lake Phase Artifacts - Points, Bifaces, and Burins (from Workman (1978)

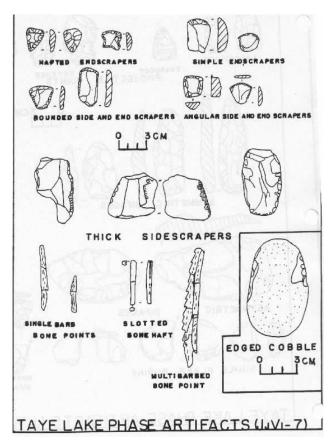


Figure 13. Taye Lake Phase Artifacts - Scrapers, Bone Points, and Net Weight. (from Workman (1978)

Both Anderson and Workman noted that the lithic artifacts at this time become increasingly crude in their workmanship, with little retouch flaking and dominated by poor, coarse-grained materials. This fact, combined with the general expansion in the size and diversity of the overall toolkit, is interpreted to represent a population that has adapted and expanded its comfortable adaptation to the boreal forest landscape to include a wider variety of subsistence technology and resources, perhaps with an increased emphasis on bone technology and a reduction in lithic technology.

Aishihik Phase - Late Prehistoric Period

Lasting from about 1,250 to about 200 years ago, this archaeological culture (Workman 1978) is essentially Northern Archaic, but differentiated from the Taye Lake phase by its presence above the White River Volcanic ash fall - Taye Lake material is below the ash. It is characterized by increased use (or perhaps only archaeological recovery) of bone and antler tools, native copper implements, and small-stemmed projectile points (Kavik or Klo-kut points⁵). While initially cooling and moist, the climate became warmer at the end of this period and the vegetation was not significantly different from today.

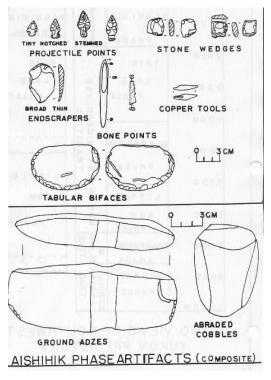


Figure 14. Aishihik Phase Artifacts.

(from Workman 1978)

Interestingly, recent dating of a large number of well-preserved atlatl darts and bow arrows found in melting ice patches in the southwest Yukon has revealed that the bow and arrow is exclusively an Aishihik Phase technology in the southwest Yukon (Farnell et al. 2005; Hare et al. 2004). Such a correlation between the second White River Volcanic ash fall and the introduction of the new bow and arrow technology replacing the longstanding atlatl is suggestive of a brief period of rapid population displacement and replacement, although undoubtedly of the same Athapaskan language family.

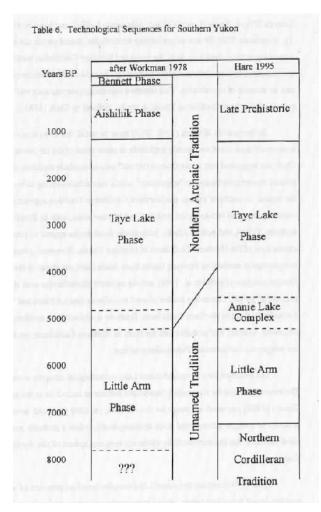
Bennett Lake Phase - Late Prehistoric

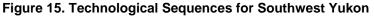
Lasting from about 200 years ago to this century, this archaeological culture (Workman 1978) is characterized by the introduction of European trade goods and their integration into aboriginal technology, and is prior to the full encapsulation and transformation of aboriginal technology into its modern form. Expedient lithic tools such as simple cobble scrapers (Upper Tanana = thi-

⁵ These stemmed points may have tapered or shouldered bases; see Campbell 1968, Morlan 1972, Shinkwin 1978.

chos), choppers, bipolar flakes, scrapers made from bottle glass and strips of metal, fish-hooks made from nails, and bunting arrow points made from spent cartridges are common at sites such as those at Dawson-Tr'ochëk (Hammer 2001), Fort Selkirk (Easton and Gotthardt 1987, Gotthardt and Easton 1988), and the Scottie Creek valley (Easton 2002b).

Discussion of Southwest Yukon Sequence





(from Hare 1995)

The figure above presents a summary of the technological sequence of the southwest Yukon discussed in the previous section. There is no doubt that there is direct historic continuity between the contemporary inhabitants of the southwest Yukon and the people of the Bennett Lake phase. Similarly there is a direct connection between the people of the Bennett Lake phase and the preceding Aishihik, since the only defining difference is the introduction of European trade goods. This connection is reflected in contemporary archaeologists' movement away from the use of these phase names towards a more regional and generalized Late Prehistoric categorization with clear affiliations to modern Athapaskan groups (c.f. Greer 1983; Gotthardt 1990; Hare 1995:125).

The relationship between the Late Prehistoric period and the preceding periods is summed by Hare (1995:17):

As outlined by Workman, most researchers agree that the Northern Archaic and Northwest Microblade traditions gradually evolved into the Late Prehistoric Athapaskan Tradition and while there was considerable regional variability there is evidence for continuity in terms of technology, settlement and subsistence patterns.

In years past, some archaeologists had suggested that the changes in technology between the Microblade and Northern Archaic periods reflected the migration of new culture-bearing people into the region (see especially Anderson 1968 and Workman 1978).

However, many archaeologists now favor models of population continuity in this period as well and suggest the possibility that the principal factor in these changes has been necessary adaptations to changes in the environment or the result of indigenous populations adapting diffused technological elements of neighbouring cultures (see, for example, Clark and Morlan 1982; Morrison 1987; Clark 1992; Hare 1995:16-17). Furthermore, Hare and Hammer (1997) have shown that the temporal range of microblades within the Yukon has more components outside the proposed range of the Northwest Microblade tradition than within it (see also Clark et al. 1999). Thus, for example, Morrison (1987) prefers the use of the term *Middle Prehistoric period* over that of the *Northern Archaic Tradition* in the Mackenzie and eastern cordilleran regions, while Clark and Morlan (1982:36) view the Northern Archaic as the later *phase* of the Northwest Microblade Tradition.

In other words, it can be argued that the changes in material culture in the archaeological record do not imply a physical replacement of the people in a region. Consider our own material culture changes from the introduction of new technology - the archaeological remains of my family or any of my neighbours 35 years ago would not have included a personal computer, diskettes, cd-roms, or videotapes. Today they do. To suggest, based on material remains alone, that the differences between the material remains of then and today reflects *the replacement of one resident population with another* is clearly wrong in this instance. It could be wrong in prehistory as well, and increasing numbers of archaeologists are considering this fact.

The notion of a Northern Cordilleran Tradition was first proposed by Clark (1983) in order to account for the presence of non-microblade archaeological components underlying microblade-bearing deposits throughout the Yukon. The application of this tradition is now generally accepted to account for early Holocene sites characterized by large straight and roundbased lanceolate point forms, large blades and flakes, and transverse notched burins, but which lack microblades. However, even this tradition is increasingly regarded as having direct continuity with the subsequent Northwest Microblade Tradition (Wright 1995; Clark et al. 1999).

The Archaeological Sequence of Eastern Beringia (Central Alaska and Northwest Yukon)

For some years the archaeological sequence of F. H. West and his collaborators (West 1996c) dominated the prehistory of Alaska; this generally agreed with the Yukon sequence of technology but favors earlier dates, based on sites within unglaciated eastern Beringia, and a slightly different terminology. The principal exception to this generalization is that the earliest components are variously classified as belonging to the Chindadn / Nenana Complex, the Denali Complex, or the Eastern Beringian Tradition. More recently Holmes (2008) and Hoeffecker (2008) have proposed new complexes or phases for the late Pleistocene technologies of interior Alaska.

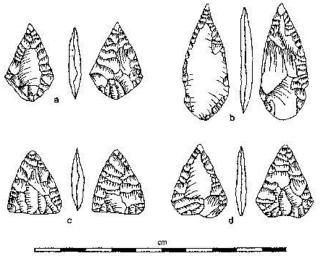


Figure 16. Chindadn ("Ancestor") points from Healy Lake.

(from West 1996c)

Chindadn Complex / Nenana Complex and Swan Point Dyuktai

The relationship between the Chindadn and Nenana complexes is currently under debate. Many of the sites in this period share similar sedimentary contexts. Located on buried paleosols below wind-blown glacial silts (loess sediments), some of these sites have exceptional organic preservation of bone, antler, and mammoth ivory, the latter presumably scavenged from earlier Pleistocene deposits exposed along river banks, which has revealed in some detail the diet of these culture carriers (Dilley 1998). Besides the expected remains of larger game – bison, elk, and sheep - their diet clearly included significant proportions of small mammals, migratory waterfowl and their eggs, and fish (Yesner et al. 1992, Yesner 1996, Yesner et al. 2011).

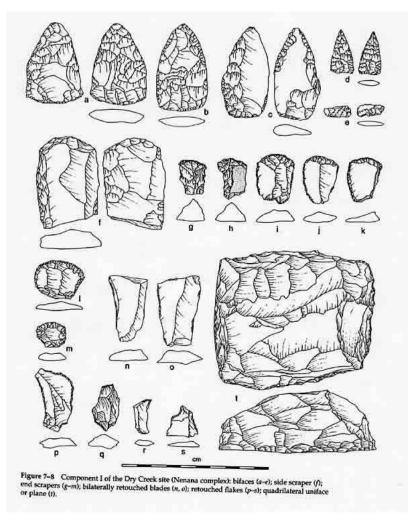


Figure 17. Dry Creek, Component I, Nenana Complex

(from West 1996c)

The Dry Creek, Walker Road, and Moose Creek sites in the Nenana valley provided the basis for the construction of the Nenana complex (Powers and Hoffecker 1989; Hoeffecker, et al.

1993). Dated to between 13 and 13.6 thousand years ago in the Nenana valley,⁶ it is characterized by an emphasis on bifacial technology on blades and flakes, triangular and teardropped shaped (Chindadn) projectile points and / or knives (Cook 1969, 1996; Holmes 2001), straight and concave-based lanceolate projectile points, perforators (including bone needles), endscrapers and sidescrapers, but is lacking microblades.

The Nenana complex appellation was subsequently extended to include a series of site components along the Tanana River proper, including Healy Lake, Broken Mammoth, and Swan Point (Goebel and Slobodin 1999; Hamilton and Goebel 1999). In earlier reports on Little John, I and my collaborators have also designated the Western lobe loess stratum component at the Little John site, which includes Chindadn bifaces, straight-based lanceolate projectile points or knives, large bifaces, bifacial blade and flake technology, endscrapers, and burins, but lacking microblade technology, as a Nenana assemblage (Easton 2007c; Easton and MacKay 2008).

Based on geographical, temporal, and technological differences, Holmes (2001) has for some time argued that we should recognize these late Pleistocene Nenana valley and Tanana valley components as separate complexes – the Nenana complex for the former and Chindadn complex for the latter. Geographically their separation is of enough distance to warrant this. Temporally the dated Chindadn complex components in the Tanana valley are all younger than those in the Nenana valley: Cultural Zone 3 at Broken Mammoth is dated to between 12.6 and 12 thousand calendar years ago (Yesner et al. 1992; Yesner 1996), Cultural Zone 3 at Swan Point is dated to between 12.5 and 11.5 thousand calendar years ago (Holmes et al. 1996; Holmes 2008), and the basal levels of Healy Lake are dated to between 9.1 and 13.3 thousand calendar years ago, with an average of c. 11 thousand calendar years ago (Cook 1969, 1996).

Technologically, all three assemblages of these Chindadn complex components at all three sites contain Chindadn bifaces along with some evidence of microblade technology:

microblades are found in small numbers at Swan Point CZ3 (34) and 44 are reported for Broken Mammoth (Krasinski 2005:46); however no microblade cores have been recovered from CZ 3 at either site. The presence of microblades negates inclusion of the Broken Mammoth and Swan Point CZ 3 assemblages in the Nenana complex. . . . Assignment of CZ 3 to the Chindadn complex is a better fit and has precedence over the Nenana complex, especially in the Tanana Valley. I place this group of components

⁶ Dry Creek, Component I is dated at 11,120 +/- 85 radiocarbon years – 13,025 +/- calibrated calendar years (Hoffecker et al. 1996). The Nenana component at Walker Road has several dates averaging 11,208 +/- 92 radiocarbon years – 13,100 calibrated calendar years (Goebel et al. 1996; Goebel 2008). The Nenana component at Moose Creek is dated between 11,730 +/- 250 radiocarbon years – 13,681 +/- 316 calibrated calendar years (Hoffecker 1996) - and 11,190 +/- 60 – 13,091 +/- 117 calibrated calendar years (Pearson 1999).

(Healy Lake Chindadn, Broken Mammoth CZ 3, and Swan Point CZ 3) in the EBt [East Beringian tradition] Phase II, and it may be possible to include the Nenana complex as well (Holmes 2008:6).




Figure 18. Chindadn Bifaces of the Tanana Valley: Top - Healy Lake Chindadn, Middle - Swan Point CZ 3, Bottom - Broken Mammoth CZ 3

(Holmes 2008)

Holmes' identification of a Phase II, which includes both Chindadn and Nenana complexes, within an "East Beringian tradition" is made in order to account for the earlier, distinct occupation at Swan Point at c. 14,000 calendar years ago, that is characterized by what he calls the Dyuktai microblade production technique, which "is based on preparing a biface (or less common, a blade or flake) preform, producing a platform by removing spalls from the lateral edge, and then detaching microblades" (Holmes 2008:5). He sees this form of microblade

production as directly derivative from the Dyuktai and Yubetsu traditions of eastern Siberia, northern China, northern Korea, and Northern Japan and distinctively different from the "Campus" or "Denali" microblade production technique.

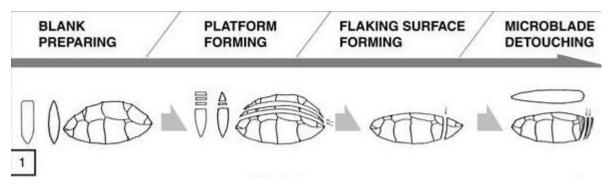


Figure 19. Yubetsu Microblade Core Production on a Biface

(from Nakazawa 2005)

The best way to distinguish between the two techniques is to compare the core platforms. Dyuktai core platforms were created and maintained by spall removal along the entire core length. Campus core platforms were created by extensive retouch followed by core tablet removal, and maintained by subsequent platform retouching necessary to detach another core tablet. The core tablets often hinged out so that some of the platform preparation trimming scars were retained. I see this as a significant difference between Beringian microblade technology, based on the Dyuktai technique, and the later Alaskan technologies of the American Paleoarctic tradition and Denali Complex, which may have been influenced by Dyuktai culture, but became an Alaskan prodigy (Holmes 2008:5).

In addition to the practice of Dyuktai microblade core preparation technique, Holmes' notes that the 14 thousand year old Swan Point Cultural Zone 4 includes transverse and dihedral burins, hammer stones, possible anvil stones, utilized flakes, and, "as minor elements", blades and blade-like flakes. No complete formed bifaces, other than those prepared for microblade production, have yet been recovered from Swan Point CZ 4, though several biface fragments and thinning flakes indicate "thin biface production . . . but the finished form of these . . . is unknown" (Holmes 2008:6). A summary of Holmes' schema is presented in the figure below (see also Holmes 2011).

Based on these arguments and the evidence from Swan Point I am now inclined to agree with Holmes that the Tanana valley components should be separated from the Nenana complex and designated as belonging to the separate Chindadn complex, which would include its expression at Little John as well. Some implications of this shift in terminology is explored further in Easton et al. (2011).

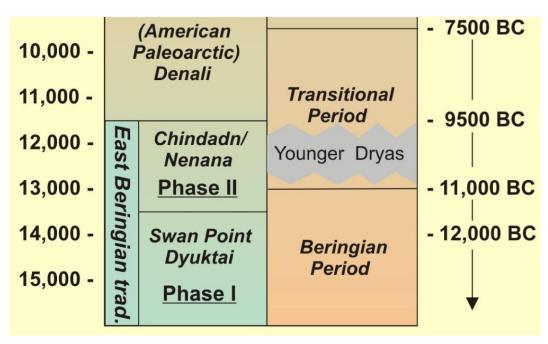


Figure 20. Late Pleistocene - Early Holocene Culture History of Interior Alaska Proposed by Holmes (2008)

(from Holmes 2008)

Denali Complex (American Paleo-Arctic Tradition / Beringian Tradition)

This archaeological culture is found from about 11,000 years ago to about 9,500 years ago and is characterized by the presence of microblades, wedge-shaped microblade cores, and burins. The American Paleoarctic Tradition was originally defined by Anderson (1970a, 1970b) on the basis of excavations at the Akmak and Onion Portage sites near the Brooks Range. It has subsequently been applied to a great number of assemblages within a wide variety of environmental contexts (maritime, transitional, interior, montane, northern, central, and coastal Alaska and Yukon). West (1981, 1996) subsumes these assemblages into an even wider Beringian Tradition that extends geographically into eastern Siberia / western Beringia, and would include the Nenana complex assemblages as well, on the basis that the lack of microblades is explained by site function – they are not found where they are not used.

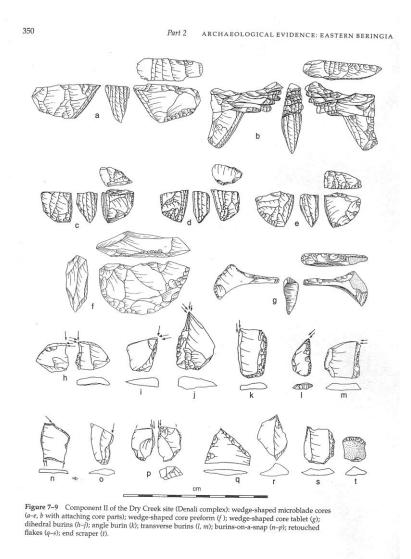


Figure 21. Microblade Technology from Component II (Denali Complex), Dry Creek Site. (from West 1996c)

The presence of wedge-shaped microblade cores (one of a number of alternative core forms from which microblades can be struck) is the common element, which unifies the designation. Some archaeologists (e.g. Dixon 1999, and myself), find the inclusion of such a variety of assemblages to reduce the utility of both constructs to little more than some indication of relationship between them; a more useful construct for the Tanana River valley is West's earlier defined Denali complex.

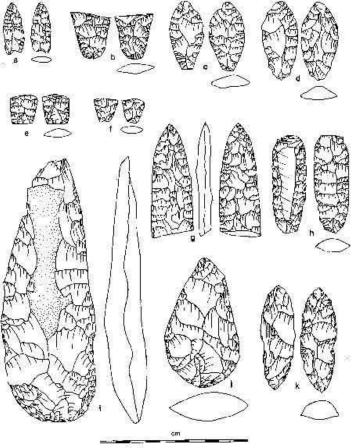


Figure 7-10 Bilaces from Component II of the Dry Creek site; complete projectile point and base fragments (a, b, c, f) bilace knives and preforms (c, d, g-3).

Figure 22. Bifaces from Component II (Denali Complex), Dry Creek site. (from West 1996c)

Northern Archaic Tradition

I have described this archaeological culture earlier. It is found from about 6,000 years ago to about 1,500 years ago in Alaska and is characterized by the appearance of small, side-notched projectile points, as well as high numbers of end-scrapers, and the presence of notched pebbles, presumably used for net weights.

Late Denali Complex

The presence of wedge-shaped "Denali" microblade cores at the Campus site, as well as other undated sites in the Tanana valley (Nelson 1935, 1937; West 1975), which have been subsequently radiocarbon dated to the late Holocene, led to the notion of a "Late Denali complex," circa 3,500 to 1,500 years ago (West 1967, 1975; Moberly 1991). It is

characterized by the presence (reappearance?) of microblades and burins, in components which otherwise are similar to the Northern Archaic (i.e., containing side-notched points, etc.).

The Campus site has been excavated on eight occasions between 1933 and 1995 (University of Alaska 1934, Rainey 1939, Moberly 1991, Pearson and Powers 2001). The initial recovery of wedge-shaped microblade cores at this site led Nels C. Nelson of the American Museum of Natural History, who examined the collection in 1935, to note: "the cores and the small endscrapers . . . are identical in several respects with . . . specimens found in the Gobi desert [and] furnish the first clear evidence we have of early migration to the American continent. . . . possibly 7,000 to 10,000 years ago" (Nelson 1935:356).

Athapaskan Tradition

This archaeological culture is found from about 1,500 years ago to about 150 years ago and is characterized by a shift to the introduction of copper technology, stemmed projectile points, and the increased use of bone and antler arrowheads (although it is likely that this is a largely a function of better preservation of more recent organic material).

Euroamerican Tradition

This archaeological culture began about 150 years ago and is characterized by the introduction of European manufactured goods and materials

Comparative Discussion of the Interior Southeastern Beringian Archaeological Sequence

As can be seen, there are several direct correspondences to be made between the Alaskan and Yukon chronologies. For all intents and purposes the Euroamerican Tradition is equivalent to the Bennett Lake Phase and the Athapaskan Tradition to the Aishihik Phase. In combination, both of these Alaskan traditions are equivalent to the Yukon's Late Prehistoric Tradition. There is also a direct correspondence between the two regions' Northern Archaic Traditions. The presence of a microblade bearing Late Denali Complex within the time of the Northern Archaic has correspondence as well. Recent analyses of the temporal range of microblade technology in the Yukon have suggested that in many local areas this method has persisted up until quite recent times (Hare and Hammer 1997; Clark et al. 1999). Grouping together both microblade and non-microblade sites with the more embracing Middle Prehistoric Period, or altering our definition of the Northern Archaic to include the presence of microblades, may be called for.

The distinguishing feature between the Denali Complex (c. 11,000 to 9,500 years ago) and the Northwest Microblade Tradition (c. 7-8,000 to 4,500-5,000 years ago) is time. Yet most researchers agree that the latter represents the migration of this technology eastward over space through this time.

Finally, there does seem to be some correspondence between the Nenana Complex and Clark's Northern Cordilleran Tradition with their emphasis on bifacially worked tools, the presence of blades, and the lack of microblades. However, we can also see distinctive differences including the presence of Chindadn type and basally thinned points in the Nenana Complex and their absence in the Northern Cordilleran Tradition.

Recent comparisons of the components associated with the Nenana and Denali Complexes has led some to suggest that these may all belong to a single over-arching tradition, which West has named the (Eastern) Beringian Tradition. West has put the case most strongly:

There is no unique Nenana artifact. Every Nenana artifact form can be duplicated in Denali. The absence of microblades surely has simpler explanations than . . . calling upon another culture - and one without antecedents at that. This certainly suggests that Nenana is, at best, a Denali variant (West 2000:4, quoted in Heffner 2002:26).

Resolution of this question may well hinge on archaeological evidence within the Borderlands region. Heffner's (2002) excavation and analysis of the KaVn-2 site, not far south of Beaver Creek, brought to light an early component dated between 10,670 and 10,130 radiocarbon years before present, which was occupied within a few hundred years of deglaciation in the area. Heffner argues that the, "assemblage can be seen as intermediary between the Nenana Complex or Northern Cordilleran Tradition and the Denali Complex or American Paleo-Arctic Tradition" (Heffner 2002:119). He goes on to argue that this fact lends support to the Eastern Beringian Tradition as the most appropriate cultural historical classification for early sites in interior northwestern North America. As noted earlier, the Eastern Beringian Tradition posits that the Nenana and Denali Complexes of Central Alaska, and by extension the Northern Cordilleran Tradition and American Paleo-Arctic Traditions as well, are technologically related and that assemblage differences in early archaeological sites can be better explained by site location, site function, and site seasonality (Heffner 2002:120).

At this point, based on the emergent evidence from the Little John and Swan Point sites, we take an alternative view which maintains the separation of the Denali and Nenana / Chindadn complexes along the lines proposed by Holmes (2008, 2011). Indeed, we have most recently proposed the separation of the Nenana and Chindadn complexes based on geographical and chronological distance, suggesting that the former be restricted to sites within the Nenana valley while the latter be applied to the late Pleistocene, non-microblade assemblages of the Tanana valley proper (Easton et al. 2011).

Archaeological Sites within the Borderlands Region

Prior to the initiation of the Scottie Creek Culture History Project by Easton in the mid-1990s, the Borderlands area had received limited archaeological attention.

Johnson first conducted survey efforts in the area in 1944 and 1948, after the construction of the Alaska Highway, but he did not record any archaeological sites in our area of interest (Johnson 1946, Johnson and Raup 1964). A number of archaeological survey efforts passed through the area during environmental impact assessments for the Foothills natural gas pipeline project in the late 1970s and early 1980s and they are summarized in Damp and Van Dyke (1982). Only one site was recorded within our area of concern. Tests at KaVn-1 recovered a small collection of debitage flakes. Walde (1991) conducted survey along the Alaska Highway right-of-way in 1991 from the border to the White River, returning to undertake mitigation excavation at Borden sites KaVn-2, KbVo-1, KbVo-2, and KdVo-3 (Walde 1994). Easton conducted some survey in the area

of Beaver Creek in 1994 (Easton 2002a). In 1999, Ty Heffner revisited KaVn-2 to complete the excavation and analysis of this site, as well as survey a number of localities around Tchawsahmon Lake (Heffner 2000, 2002). Easton has conducted additional surveys of the middle reach of Scottie Creek in 2001 and 2002 (Easton 2002), and the northern Mirror Creek drainage in 2003, 2004, 2006, and 2007 (Easton 2007c, Easton, this report). Just across the border in Alaska, a series of site surveys of historic native settlements and graveyards has been undertaken by the Bureau of Indian Affairs (BIA) on the upper Chisana and Nabesna Rivers. While several of these sites are presumed to hold additional evidence of prehistoric occupation, limited subsurface excavation undertaken in the course of the surveys did not uncover any artifacts and so do not bear directly on this current discussion (BIA 1993a, 1993b, 1995a, 1995b, 1996a, 1996b). William Sheppard undertook archaeological survey work at several localities in Alaska recovering middle and late Holocene components along lower Scottie Creek, Deadman Lake, and in the Tok Juntion area (Sheppard 1999 and 2001, Sheppard et al. 1991)⁷. Bob Satler and Tom Gillespie of the Tanana Chiefs Conference, and Easton conducted limited archaeological survey of several sites in the area about Northway and Tok, Alaska in 2006; two sites were discovered near the border, one of which, at the mouth of Mirror Creek where it meets the Chisana River, bears a similar stratigraphic profile to that found at the Little John site and consequently may be related, although no artifacts were recovered in the single test pit excavated there (Gillespie 2006). In collaboration with Tanana Chiefs Conference and Northway Village Inc. and Northway Village Council, Easton undertook testing at a number of sites in the Northway region in 2009, identifying occupations along the shores of Deadman and Hidden Lakes (Easton 2009).

Table 2, below, presents summary information on most of the archaeological sites recorded to date on the Canadian side of the border eastward to about the White River. These sites reveal a culture history pattern similar to that of the regional archaeological sequences to the west and east of the study area.

In addition to archaeological remains related to the prehistoric occupation of humans, the Mirror Creek, Little Scottie Creek, and Big Scottie Creek basins have been

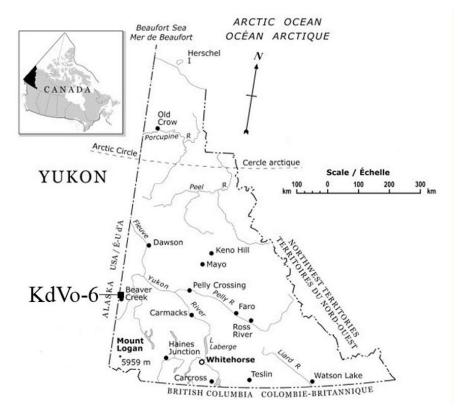
⁷ Bill Sheppard passed on in 2006; I am currently working on analyzing the last of his collections held at Northern Land Use Planning, Fairbanks at the request of Ken Pratt.

the location of the recovery of Pleistocene-age paleontological remains, including mammoth, bison, caribou, horse, saiga, and unidentified feline spp. Several associated fragments of *Equus lambei* recovered during highway reconstruction in 1996 have been dated to 20,660 +/- 100 BP. Three juvenile mammoth tusks were found close to each other in the middle Little Scottie Creek basin (MacIntosh 1997, Easton n.d.). Both the horse and juvenile mammoth tusks were recovered less than two km from the Little John site.

Ta	ole 4. Canadian Archaeological Sites of the Yukon - Alaska Borderlands.
KaVn-1	S of Sanpete Creek and E of Ak. Hwy, S of a knob located between creek bottom and Horsecamp Hill. Original find was two dark silicified siltstone-like flakes on surface. Test pits yielded 53 blue-grey flakes of various sizes. As no prehistoric sites had been previously recorded in this region of S. Yukon, the site is considered inherently valuable.
KaVn-2	Moose Lake. On a sand ridge on E side of Ak. Hwy at NW base of Horsecamp Hill overlooking Moose Lake. Archaeological site excavated during Alaska Highway realignment. The basal component is dated to be about 10,400 years BP, making this the oldest known site in southwest Yukon, the second oldest in the territory (Walde 1991, 1994; Heffner 2002)
KbVo-1	Km 1918.550, N side of Ak. Hwy on a knoll on the top of a ridge at the edge of the highway cutbank, overlooking Enger Lakes to SE. Scatter of lithic debitage, artifacts and burnt bone. Second excavation uncovered unformed tools projectile points, microblade core fragment, hide scrapers, hammerstone and eight pieces of copper. Dated at approx. 1800 years before present.
KbVo-2	N side of Ak. Hwy, km 1918.5, on top of ridge at edge of the highway cutbank overlooking Enger Lake. Initial test pits included obsidian flakes, basalt flakes and burned bone fragments. 1993 investigation included lithics and faunal material.
KbVo-3	About 320 m east of KbVo-2 on n side of Ak. Hwy. Large burnt mammal bones collected.
KcVo-1	<i>Taatsan Tôh /</i> Raven's Nest - Red Hill. On W side of Ak. Hwy, N of Beaver Creek, km 1983. Historic lookout site of the WRFN. Five lithic scatters identified; subsurface testing recovered material related to Late Prehistoric, Northern Archaic, and microblades possibly related with Workman's Little Arm phase / NWMt.
KcVo-2	<i>Owl's Skull Lookout</i> - hunting lookout northwest of middle Snag Creek. Late Prehistoric and Northern Archaic occupations indicated by debitage above the White River Ash and microblades within the B2 below the ash. Associated AMS radiocarbon date of 1770 +/-40 BP (2 Sigma Cal BP 1810 – 1570; Beta 245517). The presence of blade technology suggests an earlier occupation as well.
KcVo-3	<i>Taatsan</i> - Raven village - Traditional village site on the upper reach of Snag Creek near the international border, containing Historic, Late Prehistoric / Archaic components, based on limited testing in 2006. A similar stratigraphy with that of KdVo-6 suggests that earlier components may be present.
KdVo-1	Along Little Scottie Creek trail, ca. 1 km east of Ak. Hwy, on E side of Sourdough Hill. Prehistoric scatter.
KdVo-2	East side of Ak. Hwy, km 1949.3, approx. 150 m east of highway on the north shore of a small lake. Probably a prehistoric campsite.
KdVo-3	S side of Ak. Hwy, km 1950 at an YTG rock quarrying location. Near Mirror Creek. Prehistoric scatter of tools and bones. Dated at 810 +/- 80 BP.
KdVo-5	<i>Nii-ii</i> / [to] Look Away From – Sourdough village - Hunting Lookout associated with nearby traditional village site. Late Prehistoric and Northern Archaic occupations reported by Easton (2002a) and MacKay (2004).

17 11 7	Y 1,
KdVo-6	Large multi-component site containing stratified components of the Historic, Later
	Prehistoric, Northern Archaic, Denali / NWMt, and Nenana complex. Strata sequence
	ranges from several cc to over a m across the site. An undiagnostic component associated
	with culturally altered bones of a variety of taxa is dated to 8,900 BP and is presumed be
17 11 7 7	related to the Denali component (This Report and Easton, et al. 2004, 2005).
KdVo-7	Small multi-component hunting lookout on the Mirror Creek plain 2 km to the south of
	KdVo-6. Side-notched points of the Northern Archaic and round-based lanceloate point
KIN O	within loess similar to the Nenana stratum at KdVo-6 (Easton, et al. 2004).
KdVo-8	<i>Thee Tsaa K'eet /</i> Rock Cache Place - a hunting lookout and cache on the southeast point
	of Starvation Mountain, overlooking lower Big Scottie Creek. Limited test units recovered
	obsidian point fragment characteristic of the Northern Archaic culture.
KdV0-9	<i>Taiy Ch'ii</i> / Little Point of Hill Village - on the southwest edge of Starvation Mountain.
	Historic features include cabins, foundations, gravesites, and assorted late 19th and 20th
T	century detritus. Burial site of <i>Gaandiniklion</i> , maternal grandmother of Bessie John.
KdVo-10	Alaska Highway Military Dump - Mile 1212. Historic dump related to the building of the
** ** 4	Alaska Highway, c. 1942-1944.
KeVo-1	Naagat Káiy / Fox Den village. Traditional village site on middle reach of Scottie Creek
	containing Historic, Late Prehistoric, Archaic, Denali components, and possibly an earlier
	occupation within buried paleosols located in test pits 80 cm + below surface (Easton
<u> </u>	
KeVo-2	Contemporary trapline cabin of Mr. Joseph Tommy Johnny and traditional campsite of his
	great-grandfather, <i>Tsay Suul</i> . Early Historic remains include musket balls and beads, and
	undiagnostic, presumably Late Prehistoric flakes and debitage (Easton 2002b).
KeVo-3	Ta' ah - Historic hunting lookout containing modified flakes, hammerstone, and flake core
	(Easton 2002b); associated AMS radiocarbon date of 2220 +/- 50 BP (2 Sigma Cal BP
KeVo-4	2340 – 2120; Beta 245514).
KeV0-4 KeVo-5	Historic hunting lookout containing microblades and flakes (Easton 2002b). <i>Rupe Sha</i> / Rupe's Cabin - location of William (Bill) Rupe's cabin and trade post on upper
Kev0-5	
	Big Scottie Creek, on the west side of Paper Lake. The cabin remains can be seen from
V.V.C	the air.
KeVo-6	<i>Kelt'unduun Mann'</i> - Paper or Pepper Lake Village - large village on the east side of the lake by the same name: essentiation the middle of the 20th contury. Unterstad for
	lake by the same name; occupied into the middle of the 20th century. Untested for
T-1-1	prehistoric remains.
I able of	data adapted, with modification and additions from additional fieldwork by Easton, from
	Dobrowolsky (1997).

Having set the larger archaeological context of the region, we now turn to a detailed discussion of our work at the Little John site in 2010.



2010 INVESTIGATIONS AT THE LITTLE JOHN SITE (KdV0-6)

Figure 23. General Location of the Little John Site, Yukon Territory, Canada

LOCATION OF THE LITTLE JOHN SITE

The Little John site is located just off the Alaska Highway, twelve kilometers north of the village of Beaver Creek, Yukon, about two kilometers due East from the international border with Alaska. It occupies most of the higher surface of a knoll overlooking the upper reach of Mirror Creek, known as *Cheejil Niik* / Grayling Creek / in the local Upper Tanana Athapaskan language. It overlooks the basin of the creek below from the north and lies within the most western extension of the Tanana River drainage; Snag Creek crosses the valley about seven kilometers east of the site, marking the watershed division between the Tanana and Yukon River drainage basins.



Figure 24. Aerial view of the Little John Site from the South. KdVo-6 on left, KdVo-7 on right. Mirror Creek can be seen in the foreground, the Alaska Highway running across the centre, and Little Scottie Creek valley behind.



Figure 25. Aerial view of the Little John site from the West.



Figure 26. Aerial view of the Little John site from the Southwest

HISTORY AND METHODS OF INVESTIGATIONS AT THE LITTLE JOHN SITE

Although the Little John site lies within the Alaska Highway corridor its archaeological deposits were not discovered until 2002, during regional survey efforts associated with Easton's long term Scottie Creek Culture History Project. In that year, plans to work further up the Scottie Creek valley were delayed and several test pits were dug at the location on the recommendation of Upper Tanana Elder Joseph Tommy Johnny.⁸ The results of these tests indicated mid-Holocene (Northern Archaic) to historic occupation of the site. In 2003, an additional 61 test pits were dug across the hillside and 22 m² of the site were excavated by natural levels by the Yukon College Field School in Subarctic Archaeology and Ethnography.⁹ Thirteen of these units were in the West lobe, four in the Rock fall lobe, one in the East lobe, and the remainder scattered along the periphery of the site. These efforts recovered Nenana complex artifacts from the West lobe,

⁸ Directed by Easton, crew members consisted of Glen MacKay, Ken Hermanson, Duncan Armitage, and Joseph Tommy Johnny.

⁹ Directed by Easton, crew members consisted of Glen MacKay, Ken Hermanson, Christopher Baker, Jolene Johnny, Terrance Sam, Peter Schnurr, Nicole Schiffart, Michael Nieman, Mellissa Winters, Eldred Johnny, and Vance Hutchinson.

underlying a microblade bearing horizon, identified the presence of a paleosol containing fauna and artifacts in the East lobe, expanded the assemblage related to the mid-holocene Northern Archaic, and identified a military presence on the site, likely during the building of the Alaska highway.

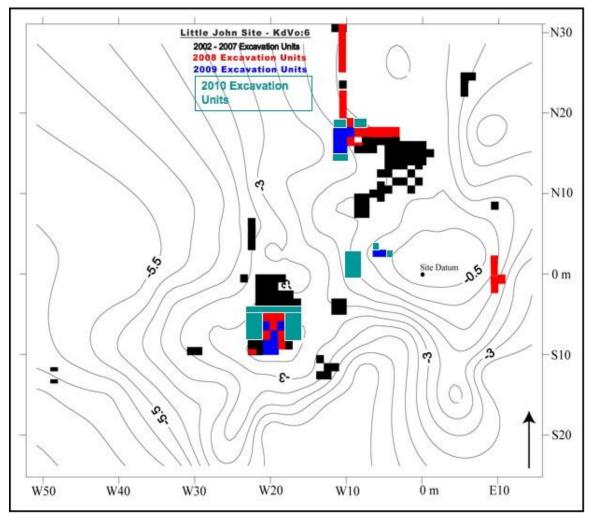


Figure 27. Location of Excavation Units at the Little John Site, 2002-2010

The Figure above shows the location of excavation units on the site through 2010. Easton (2007a:14-18) provides details on test and excavation units prior to 2007. In 2004, nine m^2 were excavated contiguous to the first unit in the East lobe, while an additional six m^2 were excavated in the West lobe; a five meter trench was also begun in the Permafrost lobe of the site.¹⁰ In 2006, with support of the White River First Nation and the Tanana Chief's Conference, 14 m² were excavated in the East lobe.¹¹ In 2007 fortynine m² units were exposed;¹² twenty-two of these remained to be fully excavated.

In 2008 nine of these units were completed to basal regolith and all were profiled and twenty-seven new units were excavated, including eight new 1 m units completed in the SW site quadrant, fourteen new 1 m units excavated to the Loess below Paleosol stratum in the NW site quadrant, and five new 1 m units completed in the NE and SE site quadrants. Due to the age and nature of the Loess below Paleosol stratum it was decided to stop excavation of the majority of units at this level in order to undertake wide area excavation in 2009. Finally, in 2008 an eight-meter trench was mechanically exposed in the Swale lobe in the far NW of the site that exposed a buried Paleosol dating to the Wisconsin Interstadial, c. 44,000 years old (Easton et al. 2009). The exposed strata were profiled and column sampled for further detailed analysis (sediment, pollen, etc.) at a later date when resources permit.

In 2009 sixteen units were excavated. Seven of these were in the West Lobe, two at the apex of the hill near the cabin, and seven in the East Lobe (Easton 2010).¹³

In 2010 thirty-two units were either fully or partially excavated. Fifteen of these were in the West Lobe, eight at the apex of the hill near the cabin, and nine in the East Lobe. Most of the East Lobe units were excavated to the loess deposits just below the

¹⁰ Directed by Easton, crew members consisted of Glen MacKay, Arthur McMaster, Paul Nadasdy, Eldred Johnny, and Joseph Graham.

¹¹ Directed by Easton, crew members consisted of Patricia Young, Camille Sanford, Glen MacKay, Eldred Johnny, Derrick Peters, David Johnny jr., Nicolas Sam, Peter Schnurr, Kathy Lowe, and Patrick Johnny.
¹² Directed by Easton and David Yesner, participants included Patricia Young and Camille Sanford of Tetlin Village, Nicolas Sam of Northway, Jordan Vandermeer, Eldred Johnny, and Derrick Peters of White River First Nation, Arthur McMaster of Yukon College, Joseph Easton, and members of the University of Alaska Anchorage - Yukon College Field School in Archaeology: Dan Stone, Lorraine Alfen, Kris Crossen, Kay Toye, Katie Herrera, Jessica Jayne, Susan Savage, Kenzie Olman, Douglas Blevins, Jessie Petersen, Nicki Dwyer, Adriana Campany, Dio Glentis, Merideth Wismer, Adam Bathe, Sam Hutchinson,

and Rita Eagle.

¹³ Directed by Easton, crew members consisted of Camille Sanford (Tetlin Village and University of Alaska Anchorage), Katie Hannigan Toye (Arizona), Emily Youatt (Reed College), Jessica Pepe (Tulane University), Ian MacDonald (Yukon College and Champagne Aishihik First Nation), Phillip Sabelli (Boston), Annalisa Heppner (U of Tennessee), Karen and Bob Rogers (Washington State), Joseph Easton (Burnaby, B.C.), Keith Jacob (Australia), Chelsea Johnny, Eddie Johnny, and Trudy Brown (Beaver Creek, Yukon), Margo MacKay, Kat Cronk, and Kate Menzel (Anchorage), Jim Guy (Victoria), Kate Crosmer (Lycoming College), and Dr. David Yesner and Danny Yesner

main paleosol complex with a view towards undertaking an area excavation of these loess sediments in 2011.¹⁴

All excavation units were excavated by trowel within unit quadrants by the natural layers identified in the site stratigraphy. Completed excavation units had at least one side profiled; many excavation units had two or more profiled. Recovered artifacts and fauna were recorded by three-dimensional provenience to the surface of the unit, unless they were recovered in the excavation screen, in which case their provenience was recorded by natural level and unit quadrant. The Electronic Appendices provide catalogues of recovered artifacts and inventoried recovered fauna. Photographs of representative strata, features, and artifacts *in situ* were regularly taken. A representative selection of these photographs is presented in this report and digital copies of additional photos are provided in the Electronic Appendix. Finally, representative sediment samples and potential radiocarbon samples were collected and archived for future analysis when resources permit.

Subsequent to field recovery, artifacts and faunal remains have been curated at the Faculty of Liberal Arts at Yukon College and catalogued by unique site numbers, along with recovery provenience and additional descriptive characteristics. Formed artifacts and modified flakes have received metric and character (form, raw material, flake or modification location, among others) descriptions, using the categories established by the Yukon Heritage Branch artifact database forms which use the FileMaker computer program. Major formed artifacts have been photographed and/or drawn. Unmodified flakes and manuports have also been described more basically; smaller, unmodified flakes are often described by lot, for example. The Electronic Appendices provide a full listing of these derived data.

In addition to basic cataloguing, faunal material has been identified to genus and species to the extent possible through comparison with known skeletal remains held by a variety of sources, including Dr. David Yesner of the Department of Anthropology, University of Alaska - Anchorage, the Yukon Heritage Branch, standard published

¹⁴ Directed by Easton, crew members are listed in the acknowledgements of this report, above.

skeletal guides, and consultations with colleagues.¹⁵ Vance Hutchinson, a biological anthropologist in Whitehorse, has also undertaken microscopic examination of the faunal material with a view identifying cutmarks or other signs of cultural modification. An Electronic Appendix provides a photographic catalogue of collected fauna and work is underway on a publication summarizing the cumulative results of our joint analyses.

Detailed distributional analysis of several representative units has been undertaken, while more limited distributional analysis of recovered artifacts has been undertaken across the site, based on recovered level, raw material, and artifact type. A first draft of an ARCVIEW GIS representation of the Little John site has begun to incorporate artifact and faunal distribution data into this model. We intend to continue this work through the fall and hope to report further on our findings next spring. A detailed analysis of Obsidian Sources in the Little John collection through 2006 was undertaken by Natalia Slobodin and Jeff Speakman and presented in our 2007 report (Easton 2007a); additional analysis of subsequently collected obsidian has been undertaken by Jeff Raisic and will be summarized in an upcoming publication. The general trends identified in our 2007 report are sustained.

A series of conference and published presentations of work at the Little John site has allowed for broader public education and more focused peer review of the excavations to date. These have included an eight-part series in the Yukon News covering the 2003 excavations (Easton 2003), presentations at meetings of the Alaska Anthropology Association, the Arctic Sciences Conference of the American Association for the Advancement of Science, the University of Alaska Fairbanks - Yukon College Symposium on the History of Alaska-Yukon Communications, and a major symposium on Beringia at the Society for American Archaeology meeting (Easton, et al. 2004, Easton 2005, Easton, et al. 2007, Hutchinson, et al. 2007, Easton and Hyslop 2008, Easton, et al. 2008a, Easton et al. 2008b, Yesner et al. 2008a). Archaeological publications include the journal *Current Research in the Pleistocene* (Easton, et al. 2007b, Easton et al. 2009), an invited contribution to a volume on projectile point sequences in the North American northwest edited by Roy Carlson and Martin Magne

¹⁵ These colleagues have included Vance Hutchinson, David Yesner, Scott Gilbert, David Mossop, Greg Hare, Susan Crockford, Paul Mateus, and Grant Zazula.

(Easton and MacKay 2008), and a new volume on lithic industries of Beringia forthcoming from Texas A&M University Press (Easton, et al. 2011, Yesner et al. 2011). Ethnographic publications arising from research on the borderland include an ethnohistorical account of the government survey of the Yukon - Alaska border (Easton 2007b), an essay documenting contemporary hunter-gatherer values embedded in the *Dineh* Way (Easton 2007c), a multi-disciplinary study of the contemporary subsistence fishery in the Upper Tanana River Watershed (Friend, et al. 2007; Friend, Holton, and Easton 2007), and an examination of contemporary conflicts between *Dineh* and Game Management views of animals (Easton 2008). Based on her fieldwork participation in 2009 and subsequent field interviews in January 2010, Emily Youatt and Easton presented a paper on contemporary Borderland *Dineh* Identity at the 2010 meetings of the Alaska Anthropology Association. Ms. Youatt also completed and successfully defended her honours thesis on the topic at Reed College, Oregon in May of this year. A short public interpretation poster was prepared by Easton for the White River First Nation for distribution in 2008.

As a result of this exposure, the significance of the Little John site is being recognized within the discipline. A description of results through 2005 is included in the most recent summary of early western subarctic prehistory (Hoeffecker and Elias 2007). Collaborative field schools were held with the University of Alaska Anchorage and Yukon College in 2007 and 2008, and Dr. David Yesner once again joined our fieldwork in 2009 and 2010.

Financial and In-Kind support of continued fieldwork and analysis on the Yukon Alaska borderlands in 2010 was been received from the White River First Nation and the School of Liberal Arts, Yukon College.

Research plans for 2011 include continued excavations at the Little John site, additional archaeological survey in the region, including several sites on Northway Native Incorporated and Tetlin Village lands in Alaska in the context of community archaeology and ethnography camps, further ethnobotanical documentation, and additional ethnographic documentation as opportunities arise.

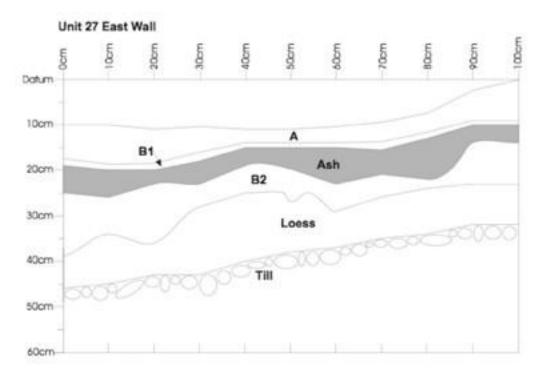


Figure 28. Representative Stratigraphic Profile, West Lobe.

GENERAL STRATIGRAPHY AT THE LITTLE JOHN SITE

In general terms the geological stratigraphy of the site consists of a basal regolith comprised of a volcanic dyke (Reger, pers. com 2009), overlaid with sparse glacial till representing a glacial maximum known locally as the Mirror Creek glacial advance, variously dated to the Late Illinoian - MIS 6, c. 140000 BP (Bostock, 1965; Krinsley, 1965) or the Early Wisconsin – MIS 4, c. 70000 BP (Denton 1974; Hughes et al., 1989). Above this are found loess sediments laid down during the Younger Dryas Climatic Event (Reger pers. com. 2009) varying in thickness from a few to over sixty centimeters, and then ten to twenty centimeters of Brunisols typical of the boreal forest in the region. In most areas this B horizon is intersected by a volcanic ash layer of up to several centimeters which radio-carbon dates suggest is a tephra deposit of the second White River volcanic eruption, c. 1200 BP (West and Donaldson 2002; Lerbekmo and Westgate, 1975). A thin (1 - 2 cm) A/O horizon caps the sequence.

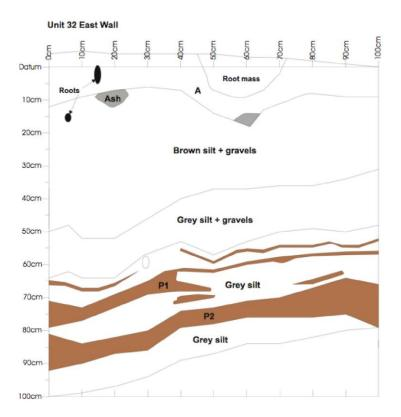


Figure 29. Representative Stratigraphic Profile, East Lobe.

The discontinuous depth of these strata is accounted for by the undulating topography of the site, which ranges from over meter deep basins to eroding hillsides. The stratigraphy is also complicated by the action of both ancient and contemporary permafrost, solifluction, and what seems to be a mass wasting event (probably a series of colluvial deposits originating from the higher ground to the North) over a portion of the site (Reger pers. com. 2009). Because of this differentiation in depth and nature of strata we have divided the site into five zones or lobes (see Fig. 30, below).

The West Lobe, where the strata are most shallow, occupies the southwestern hillside on which deposits range from five to thirty centimeters. The Permafrost Lobe, where frozen ground is encountered mere centimeters from the surface, occupies the north-facing slope of the knoll. The Rockfall lobe, where large boulders lie through the brunisol and loess deposits, runs roughly through the centre of the site on a north – south axis. The East Lobe, a large basin that troughs east from the site, and which contains the deep sedimentary deposits of one hundred centimeters and more and series of paleosol strata near the bottom of the sequence. Capped by forty to sixty centimeters of loess

below the B horizon, this paleosol complex contains a well preserved, culturally deposited faunal assemblage, in direct association with lithic artifacts. Test excavations in 2007 revealed that the basal bedrock dips sharply North of the East lobe into what I now designate as the Swale lobe; Unit N31W11 was excavated to a depth of nearly 5 meters through loess before it was abandoned due to safety concerns.

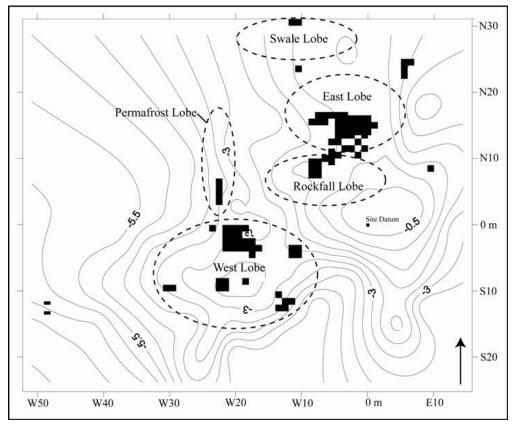


Figure 30. Stratigraphic "Zones" of KdVo-6.

In 2008 a mechanical excavator run by Walter Dyke of Beaver Creek exposed a trench through this area, revealing massive loess deposition above organic paleosols subsequently dated to between 42,000 and greater than 46,000 years old, representing a depositional episode during the last Wisconsin Interstadial or perhaps earlier (Easton et al. 2008).





Figure 31. The Road Trench from the South and Detail of Paleosol complex at the North end of the Road Trench.



Figure 32. Detail of organic paleosol below massive loess, north end of Road Trench.

Excavations in 2009 in the East Lobe revealed an apparent trend for greater separation of the paleosol complex into increasingly distinct strata as we exposed Units to the North and West of our previous excavations, trend continued in our excavations in 2010. This is well illustrated in the exposure of the West Wall of Unit N17W11, shown below. A lack of financial resources to date these strata separately prevents us from refining our chronology of these deposits beyond the 10 - 12 thousand calendar years

established by previous AMS dates on bones within these strata, but the possibility to do so is emerging as we explore these deposits further.



Figure 33. Unit N17W11 SW showing separation of Paleosol Complex strata.

Similar to our work in 2008 and 2009, as we moved further North in our East Lobe area excavation in 2010 we encountered increasing macro-organic detritus in the lower Paleosol complex, characterized by wood flakes, fleks, and slivers and chunks of carbonized wood. An example of this is seen in Unit N18W11, illustrated below. We suspect, although cannot demonstrate, this higher macro organic content is a function of the level's proximity to the permafrost. In any event, samples of materials encountered were taken as potential AMS dating and identification of wood species when resources allow.



Figure 34. Wood Fragments in N18 W11. L: SW Corner of Unit. R: Detail of Wood Fragments.

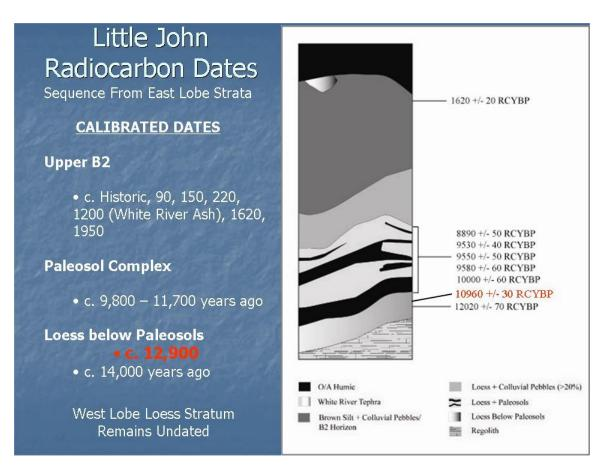


Figure 35. Selected Radiocarbon Dates at KdVo-6.

RADIOCARBON DATES AT KdVo-6

At present there are 15 AMS radiocarbon dates that relate to the Little John site that have been returned on 16 samples submitted to the Beta-Analytic laboratory in Florida; one bone sample had insufficient collagen to allow dating. The Figure above shows the accumulated dates from the East Lobe, while the Table below summarizes these AMS dates that range from the most recent past through the Holocene to the terminal Pleistocene, and further to what seems to be a Wisconsin Glacial Period Interstadial.



Figure 36. Culturally modified Bison spp. verterbrae remains in situ, loess below paleosol stratum, dated to 12020 radiocarbon years or c. 14,000 calendar years before present.

Most significantly a radio carbon sample on a vertebrae from *Bison spp*. recovered from the loess below the paleosol horizons in the East lobe has returned a date of 12020 +/- 70 radio carbon years, which calibrates to a calendrical date of between 14050 - 13720 years ago. Another sample from a *Cervus spp*. proximal innominate fragment from this same level was dated in 2010 and returned a date of 10960 +/- 30 radiocarbon years, which calibrates to a calendrical date of 12, 885 +/- 91. Thus, the East lobe of the Little John site may contain one of the oldest human occupations known in Eastern Beringia (the lowest level at the Swan Point site has been dated by multiple radio carbon dates to circa 14,100) and certainly one of the oldest prehistoric sites in contemporary Canadian geography.



Figure 37. Proximal Innominate (illium) of Wapitti dated to 10960 +/_ 30 RCYBP - 12885 +/-91 Cal YBP from Loess below Paleosol, N13W02 – Fa 2006-41 (n.b. number in photo is field number)..

Finally, we have also analyzed a fragment of ivory from a scatter of this material found eroding from the hillside across the highway from the Little John site, which produced a date of 38160 +/- 310 RCYBP (Beta 231794); we presume it is from *Mammuthus*. Combined with the recovery of additional Pleistocene fauna in the area representing specimens of *Bison, Equus, Mammuthus, Rangifer*, and possibly *Saiga*, including an *Equus lambei* specimen, recovered about two km from the site, which has been radiocarbon dated to 20660 +/- 100 RCYBP (Beta 70102; MacIntosh 1997:84), these fauna confirm that the area about the Little John site was capable of supporting a range of mega-fauna during the mid to late Wisconsin glacial period from at least 38,000 years ago. Subsequently, it is clear that this region holds considerable potential for the recovery of additional paleontological remains related to the Beringian prehistory of the Yukon.

Lab #	14 C age	Calibrated 2 ∂	Level	Unit	DBS cm	Material	13C/12C	Comments
Beta 181485	130.44 +/- 0.86 pMC	N/A	B2 - L		15- 20	Wood		material was living in last 50 years
Beta 182798	8890 +/- 50	10190 – 9865 and 9855 – 9780	Paleosol	U20SE	67	Bone collagen, rangifer?	-19.7 o/oo	AMS 9/26/03
Beta 182799	1740 +/- 40	1725 – 1545	B2	U5NE	11.5	Charred material	-25.6 o/oo	AMS – below ash date 2nd (c. 1200 BP) WR tephra on site
Beta 217279	9530 +/- 40	11090 – 10930 and 10880 – 10690	Paleosol	U 32	70	Bone collagen, rangifer	- 19.8 o/oo	AMS 6/30/06
Beta 218235	9550 +/- 50	11120 – 10690	Paleosol	31	54.5	Bone collagen, Swan femur	-19.1 o/oo	AMS 8/03/06
Beta 231794	38160 +/- 310	No Calibration	surface	n/a	0	Bone collagen, ivory prob. mammuthus?	-21.2 o/oo	fragment from hillside across road from KdVo6
Beta 231795	1620 +/- 40	1600 - 1410	B2	N14W4		Charred material	-27.6 o/oo	AMS
Beta 241522	9580 +/- 60	11170 - 10700	Paleosol	N16W8	98	Bone collagen, bison radius	-20.3 o/oo	AMS
Beta 241523	12020 +/- 70	14050 - 13720	Loess below Pale0sol	N17W4	85	Bone collagen, bison vertebra	-19.1 o/oo	AMS date similar to Component 1, Swan Point
Beta 241525	10000 +/- 60	11760 - 11250	Paleosol	N17W7	84	Bone collagen, wapiti phalanx	-20.4 o/oo	AMS
Beta 245515	250 +/- 40	2340 – 2120	B2	S19W9		Charred material	-23.0 o/oo	AMS assoc. w/ foliate and dimunitive points
Beta 245516	100 +/40	20 th Century	B2	S16W18		Charred material	-24.4 o/oo	AMS
Beta 245518	1950 +/- 40	1990 – 1820	B2	N9W8		Charred material	-25.0 o/oo	AMS
Beta 246741	42480 +/- 1460	n/a	Swale Paleosol	Swale	250	Wood	-26.7 o/oo	AMS
Beta 246711	>46,000	n/a	Swale Paleosol	Swale	280	Wood	-28.0 o/oo	AMS
Fa06- 141	10960 +/- 30	12703 – 13067	Loess below Paleosol	N13W02	52.5	Bone collagen, wapiti inominate	- 19.7 o/oo	AMS

SUMMARY OF RECOVERED FAUNA

One hundred and fifty faunal elements were recovered during excavations at KdVo6 in 2010. As in years past, many of these consist of fragmented lots that are unidentifiable beyond large or small mammal, however a good selection are identifiable to lower levels of genus or species. An analytical summary of recovered fauna through 2009 is presented

in Yesner et. al 2011, included as an appendix to this report. Recovered fauna from 2010 is detailed in the attached faunal databases in both Filemaker (with photographs) and Excel formats. The following tables provide a summary of these data.

Summary	Level							
Fauna	0/A	B1	Ash	B2	PSC	LbPSC	Grand Total	Percentage
Bison	0	0	0	0	10	2	12	8.00%
Caribou	0	0	0	0	3	0	3	2.00%
Pig	1	0	0	0	0	0	1	0.67%
Indeterminate	124						~	89.33%
Mammal	0	1	0	0	2	6	9	6.00%
Small Mammal	44	11	5	35	1	1	97	64.67%
Med Mammal	1	0	0	0	5	1	7	4.67%
Large Mammal	0	0	0	0	1	2	3	2.00%
Bird	1	0	0	0	11	1	13	8.67%
Med Bird	0	0	0	0	1	0	1	0.67%
Indeterminate	0	0	0	0	4	0	4	2.67%
Grand Total	47	12	5	35	38	13	150	100%

Table 6. Summary of Recovered Fauna by Level, KdVo6-2010

Fauna	Count	Percentage
Bison	12	8.00%
Caribou	3	2.00%
Pig	1	0.67%
Indeterminate	134	89.33%
Mammal	9	6.00%
Small Mammal	97	64.67%
Med Mammal	7	4.67%
Large Mammal	3	2.00%
Bird	13	8.67%
Med Bird	1	0.67%
Indeterminate	4	2.67%
Grand Total	150	100.00%

Table 7. Count / Percentage of Recovered Fauna, All Units, KdVo6-2010

Fauna from the upper levels (O/A n= 47; B1 n=12; Ash n=5; and B2 n=35) account for 66% of fauna recovered in 2010. With the exception of an historic pork chop bone found in the A level, they are highly fragmented and calcined and difficult to identify beyond the Mammal Order, although the majority (n=98) seem to be from smaller mammals; only one specimen from the O/A level could be assigned to a medium or larger mammal.




Figure 38. Examples of Fauna Remains from Upper Levels, KdVo6-2010. L: Fa10-75-79; R: Fa10-95-99

In the Northwest Quadrant of the site (East Lobe), thirty-eight faunal specimens were collected from the Paleosol Complex (PSC) and thirteen specimens from the Loess Below Paleosol Complex (LbPSC), which includes an ill-defined and discontinuous Paleosol stringer; together these fifty-one specimens represent 34% of the total fauna recovered in 2010. Of these, twelve specimens could be definitely identified as Bison (10 from the PSC and 2 from the LbPSC) and three as Caribou (all from the PSC), while the remaining thirty-six can be identified as comprising nineteen Mammal specimens and thirteen Bird specimens, while four specimens are too fragmented to identify even to Order.



Figure 39. Bison Metapoidal from N19W12, LbPC at 79 cm below surface

The eleven bird specimens provide further support for the exploitation of Order *Aves* by occupants of the lower levels at Little John, which is currently dated to between 13,000 and 14,000 years ago, and from above in the 10 - 12,000 year old Paleosol

Complex levels (e.g. Fa10-40 through 44). For example, Fa10-12 is a medial fragment of a long bone from a medium sized unidentified bird species recovered from Unit N15W12 from a Paleosol below the Paleosol Complex level (tentatively designated P5) at 90 cm below surface.



Figure 40. KdVo6: Fa10-12, Medial Aves Long Bone Fragment, N15W12, P5





Figure 41. KdVo6: Fa10-40 - Fa10-44, Bird Bone Fragments from Unit N19W08, PC3(P4) – P5

SUMMARY OF FEATURES FROM THE LITTLE JOHN SITE, 2010

Twenty archaeological features were recorded in the course of excavations in 2010. In addition we were able to complete a detailed initial survey of the log cache / cabin first discovered in 2008. Below we provide examples of several of these features; a full log of recorded features by unit is provided in the Table below and in the print and electronic appendices.

	KdVo6 – 2010 Archaeological Features								
2010-01	S13W14	O/A	Historic milled 2 x 4s						
2010-02	S14W14	B1	Cobble and and Pebble concentration						
2010-03	S14W18	O/A / top of B1	Historic milled planks, mapped in Unit Book						
2010-04	S14W14	B2 top	Burned / charcoaled logs						
2010-05	S16W15	Top of B2	Ash and burned log						
2010-06	S12W19	Top of B1	Historic milled planks						
2010-07	S12/13/14W	Top of B2 into	Cobble alignment through three adjacent						
	19	B1	units						
2010-08	N1W9/10 &	O/A	Historic milled wood – cedar?						
	N2W9/10								
2010-09	S11W13	Top of B2/Ash	Hearth feature in East Wall Profile						
2010-10	S15W13	B2	Hearth feature mapped in Wall Profiles						
2010-11		Surface	Historic Cache / Cabin Feature NE Site Q						
2010-12		Surface	Historic Debris field assoc with 2010-11						
2010-13	N17W13	B / C	Bowl-shaped B sediment into colluvial loess						
2010-14	N3W10	Top of B2	Hearth feature mapped in profile						
2010-15a	N2W9	Top of B1	Heath feature mapped in profile						
2010-15b	N3W9	Top of B1	Hearth feature in adjacent unit						
2010-16	N15W12	Top of B1	Hearth feature mapped in Unit Book						
2010-17	N19W12	Middle PC (P3)	Hearth feature?						
2010-18	N19W11	Middle PC (P3)	Hearth feature in adjacent unit						
2010-19	N15W11/12	Top of PC (P2)	Hearth feature across unit						
2010-20	N15W12	Middle PC (P3)	Circular Cobble/Pebble feature in						
			association with hearth smears? Photos only ¹⁶						

Table 8. KdVo6 - 2010 Archaeological Features by Unit and Stratum

¹⁶ The field note book for Unit N15W12 for 2010 was inadvertently taken by one of the student participants away with her; repeated requests for it to be returned have not been met.

Feature 2010-11 is the first detailed measured survey of the log cache / cabin feature located on the extreme eastern perimeter of the site below the historic dump zone from the first Alaska Highway roadbed.

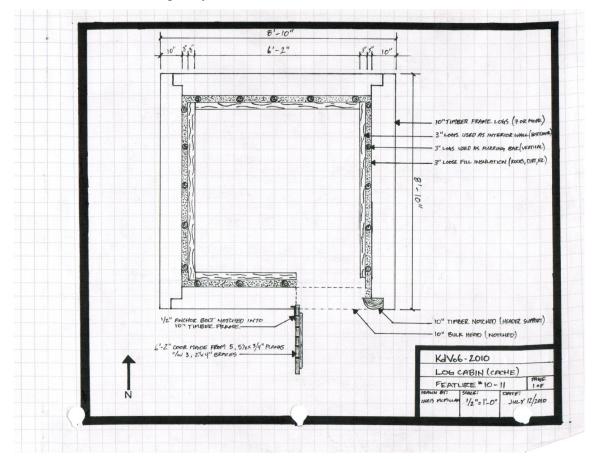


Figure 42. Vertical Plan of KdVo6 - Feature 10-11, Log Cache / Cabin, NE Site Quadrant

The feature is nearly square at 8 feet 10 inches along its outside perimeter which is made up of 10 inch horizontal timber frame logs, within which are 3 inch vertical logs used as furring bars against 3 inch horizontal interior wall logs; between the interior and exterior logs is about 3 inches of insulating fill comprised of dirt, rocks, sod, and twigs. No excavation was attempted within the interior of the cabin. Who constructed this for what purpose remains unclear; local inhabitants professed no knowledge on the matter and given its provenience to the original highway path, and its strict symmetrical measurements, it may represent an artifact of the military highway construction period, c. 1942-43 documented elsewhere on the site.

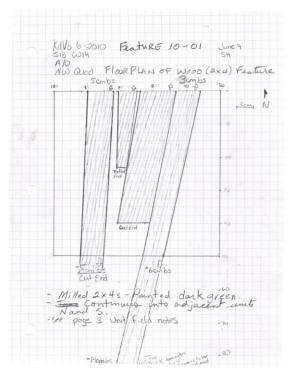


Figure 43. Horizontal Plan, KdVo-6 Feature 2010-01 Historic Planks, S13W14



Figure 44. Oblique Vertical Photo, KdVo-6 Feature 2010-01 Historic Planks, S13W14

Feature 2010-01 is in the West lobe in Unit S13W14 in the O/A stratum and is a continuation of the series of highly decayed planks that extended into Units S13W13 and

S15W16 in 2009 and Units S12W15, S12W17, S13W16, and S14W15 in 2008. The planks were milled timber, all clearly standard 2 X 4s, and painted a dark green. The planks lay roughly parallel to each other. The remains are clearly from the historic (20th century) era and analogous to historic constructions of small smokehouses or temporary shelters common in the area. Query of local inhabitants do not recall such a structure in this locality constructed by them and the remains may be related to the sites' occupation by builders of the Alaska Highway in the early 1940s.

Feature 2010-02 is a Pebble / Cobble complex found in Unit S14W14 in the B1 stratum consisting of Hammer Stones, Anvil Stones, and Pebble artifacts that were used as smaller Hammers and Boiling Stones. Many of them are illustrated in the Lithic descriptions below, while the photo below shows them *in situ*. Further distributional mapping of this complex with adjacent units is required to determine wider spatial patterns in this Late Prehistoric level.



Figure 45. KdVo-6, Feature 2010-02, Pebble / Cobble Complex, S14W14, B1 Stratum

Feature 2010-19 is a hearth feature associated with bison bone in the upper Paleosol Complex (P2) in the South-East Quadrant of Unit N15W11 and shown in the photographs below.



Figure 46. Overview - Feature 2010-19, Hearth in N15W11SE (L unit), Upper Paleosol (P2) from the North



Figure 47. Unit View - Feature 2010-19, Hearth in N15W11SE, Upper Paleosol (P2), from the North

The feature seems to be bisected by solifluction lobe of loess that may have followed a krotovina, the possible outline of which is seen as the sinuous exposure diagonally across the unit. The bison bone is seen as the white object at the western edge of the hearth outline to the southeast of the centimeter scale in the middle of the unit.



Figure 48. Detail View - Feature 2010-19, Hearth in N15W11SE, Upper Paleosol (P2), from the North

Feature 2010-20 is a cobble and pebble concentration, roughly circular in plan in the Eastern Quadrants of Unit N15W12 in horizontal association with a hearth smear of highly organic matrix, shown in the photographs below. The rocks are well below the upper loess with colluvium and are assumed to be cultural manuports.



Figure 49. KdVo6 Feature 2010-20, Cobble and Pebble Concentration, N15W12 (R unit), Middle Paleosol Complex (P3), from the North



Figure 50. KdVo6 Feature 2010-20, Oblique View, Cobble and Pebble Concentration, N15W12, Middle Paleosol Complex (P3)

SUMMARY DESCRIPTION OF SELECTED LITHIC ARTIFACTS FROM THE LITTLE JOHN SITE, 2010

This section provides summary descriptions of a selection of the major formed artifacts recovered at the Little John site in 2010; a fuller inventory is provided in the print and electronic appendices, while the tables below provide a summary of the total formed and unformed artifacts recovered at Little John in 2010.

Site	(All)	1									
Site Quad	(All)										
Summary	Level O/A	B1	Ash	B2	WL Loess	EL Loess	PSC	PbL	Other	Grand Total	%
Artifact Type			100000000000								
Biface	0	0	0	11	2	0	0	0	0	13	1.17%
Blade	0	0	0	3	1	0	0	0	0	4	0.36%
Microblade	0	1	2	14	1	0	0	0	0	18	1.62%
Microblade Core	0	0	0	1	0	0	0	0	0	1	0.09%
Core Tablet	0	0	0	3	0	0	0	0	0	3	0.27%
Scraper	0	1	0	7	2	0	0	0	0	10	0.90%
Bone Tool	1	0	0	0	0	0	0	0	0	1	0.09%
Flakes	9	19	11	682	107	3	20	16	2	872	78.70%
Hammerstone	0	7	0	4	17	0	3	0	0	33	2.98%
Cobble / Pebble	23	4	2	31	3	1	29	6	0	113	10.20%
Fire Altered	0	2	1	10	3 3	0	0	0	0	18	1.62%
historic	10	2	0	0	0	0	1	0	1	14	1.26%
Other	0	1	0	7	0	0	0	0	0	8	0.72%
Grand Total	43	37	16	773	136	4	53	22	3	1108	100%

Table 9. Summary of Recovered Artifacts by Type and Stratum, KdVo6-2010

Bifaces

Group Label

Bifaces

Label	(All)			
Raw Material	Biface Metrics Length (mm)	Width (mm)	Thickness (mm)	Cortex
basalt				
2591	20.1	12.07	4.65	0
2661	20.72	23.03	6.84	0
2709	27.09	25.67	6.03	25
2784	42.43	49.51	8.2	0
2921	27.15	24.45	5.69	0
3084	78.22	57.33	10.53	25
chert				
2697	60.04	27.64	10.86	0
2716	46.74	21.82	7.64	0
2775	8.7	6.74	1.77	0
obsidian				
2618	18.45	19.46	17.38	0
2706	59.64	23.32	11.61	0
2773	26.71	28.18	8.21	25
2774	28.18	27.7	7.7	0



Page 72 of 114

Thirteen formed bifaces or biface fragmennts, presumably used as projectile points or knives, were recovered during excavations at Little John in 2010. Their distribution is summarized in the Table above, while photographs and general descriptions follow.

Basalt Bifaces

KdVo6: 2591 is a proximal Biface fragment recovered from the bottom of the B2 stratum of Unit S12W19. It is made on coarse-grained basalt with irregular flaking and a slightly concave thinned base.






Figure 51. KdVo6:2591, Proximal Biface Fragment, S12W19 B2.

KdVo6: 2661 is a proximal Biface fragment recovered from Unit S14W13 near the top of the B2 horizon at a depth of 2 cm below the surface. It is made on coarse grained basalt and exhibits irregular flaking and a slightly concave irregular base similar to KdVo6:2591. A channel runs along the center-line of one side from the base to the medial section.





Figure 52. KdVo6:2661, Proximal Biface Fragment, S14W13, B2.

KdVo6: 2709 is a complete Biface made on coarse grained basalt from Unit S16W15 from the B2 stratum at a depth of 29 cm. The point is triangular, with wide shoulders and a contracting stem that flares outwards at the base. Its form is similar to MacNeish's "Besant" style (MacNeish 1964, Figure 87, Nos. 4 and 5), and is found in Northern Archaic collections throughout central Alaska (personal communication, B. Potter).







Figure 53. KdVo6:2709 Complete Corner Notched Biface, S16W15, B2

KdVo6:2784 is a Biface fragment recovered in Unit S14W14 from the Loess stratum at a depth of 19 cm below surface. It is made on coarse grained basalt and is

irregularly flaked. The fragment seems ovoid in form suggesting it functioned as a knife or cutting implement rather than a projectile point.






Figure 54. KdVo6:2784, Biface Fragment, S14W14, Loess level.

KdVo6: 2921 is a nearly complete Biface made on coarse grained basalt found in Unit S14W18 in the Loess stratum at 19 cm below surface. It is irregularly flaked invasively along all margins. Its rounded base and contracting distal broken end is suggestive of Holmes' (2001) Chindadn Type 1 form, although the quality of the material and crudeness of the flaking make this merely suggestive.



Figure 55. KdVo6: 2921, Broken Biface, S14W18, Loess Stratum.

KdVo6:3084 is a thick cobble flake recovered from Unit N15W12 in the B2 stratum that has been bifacially flaked and is retouched along the curved edge. It is made on medium grained basalt and is similar in material appearance to a series of large modified and unmodified flakes found in the SW quadrant of the site.





Figure 56. KdVo6:3084 , Bifacially Worked Split Cobble, N15W12, B2 Stratum.

Chert Bifaces

KdVo6: 2697 is a complete Biface on brown chert found in Unit N1W9 in the B2 stratum at 20 cm below surface. It is asymmetrical in outline, plano convex in cross-section, with slight basal thinning but no basal grinding. Primary flaking is variable with regular bifacial retouch flaking along most of the right and much of the upper left margins.





Figure 57. L: KdVo6:2697. Asymmetrical Biface on Brown Chert, N01W09, B2 Stratum.

KdVo6: 2716 is a contracting stemmed Biface with expanding base on black and grey chert from Unit S13W14 recovered from the B2 stratum at 21 cm below surface. The shoulders are uneven giving the piece an assymetrical outline and it is plano-convex in cross-section. It bears invasive flake scars which display a weak collateral pattern. The base is slightly rounded with minimal thinning.






Figure 58. KdVo6:2716 Contracting Stemmed Biface on Chert, S13W14, B2 Stratum

KdVo6:2775 is a small distal fragment of a Biface made on light grey chert recovered at the base of the B2 stratum of Unit S11W13. Other than noting it bears irregular bifacial retouch along its edges there is not much more to be said of this piece.




Figure 59. KdVo6:2775, Distal Biface Fragment, S11W13, B2 Stratum

Obsidian Bifaces

Four Biface fragments made on Obsidian were recovered at KdVo-6 in 2010. One is from the B1 and three from the B2 stratum; two of these pieces refit to form a complete biface.

KdVo6:2618 is a medial Biface fragment recovered from Unit S13W14 from the B1 stratum made on Wiki Peak obsidian. Other than its invasive and irregular flaking pattern there is little to say about this specimen.





Figure 60. KdVo6:2618, Obsidian Biface Fragment from Unit S13W14, B1 Stratum

KdVo6:2706 is a large (59.64 mm long / 23.32 mm wide) Biface missing its distal end recovered from Unit S11W13 from the B2 stratum made on Wiki Peak obsidian. The base is round and the piece is convex in plan view, caused by a pattern of collateral flaking creating a median ridge on both sides of the specimen.







Figure 61. KdVo6:2706, Obsidian Biface Fragment from Unit

KdVo6:2773 and 2774 are two Biface fragments that refit to form a complete Obsidian Biface; both were recovered from Unit S16W15 within the B2 stratum – 2773, the proximal fragment, from the NE quadrant and 2774, the distal portion, from the SE quadrant. Together the piece is ovate in form, and bears invasive irregular flaking and steep retouch along its distal margins. The source is Wiki Peak.





Figure 62. KdVo6:2773 / 2774, Refitted Complete Obsidian Biface, S16W15, B2 Stratum

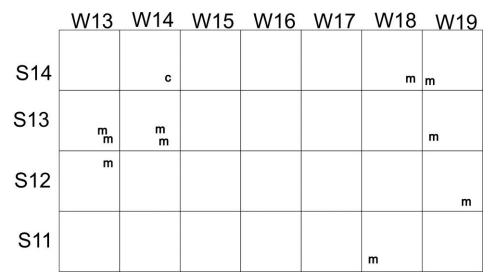
Microblade Technology

Sixteen Microblades were recovered from the West Lobe B1 (n=1), Ash (n=2), B2 (n=12), and Loess (1) strata at KdVo-6 in 2010. The Table below provides a summary of their metric character; all of the microblades were fashioned on grey / light grey or black chert. Three of them, including the one black chert specimen, were recovered in the NW quadrant of the site on the hilltop while the remaining thirteen microblades came from the SW quadrant down below on the site's promontory overlooking Mirror Creek (West Lobe).

Group Label	Microblade			
Label	(All)			
	Microblade Metrics			
Raw Material	Length (mm)	Width (mm)	Thickness (mm)	Cortex
basalt				
2956	18.5	10.28	2.02	0
chert			LINE POPULATION	
2589	12.96	8.67	2.26	0
2633	6.37	8.68	1.64	0
2640	10.63	6.95	1.77	0
2707	6.02	2.93	0.72	0
2712	12.61	6.36	1.33	0
2713	14.7	7.42	1.14	0
2715	7.75	2.69	0.88	0
2718	5.77	4.47	0.8	25
2721	16.11	6.45	1.57	0
2858	9.63	6.23	1.79	0
2897	11.74	3.6	1.82	0 0 0 0
2898	10.97	5.78	1.34	0
2915	18.57	7.5	1.42	0
2958	15.28	8.82	0.97	0
3175	12.12	5.23	1.23	0
obsidian				
2978	9.94	8.68	0.71	0

Table 11. Raw Material and Metric Characteristics of Microblades, KdVo6-2010

The microblades from the West Lobe seem to occur in two loci based on recovery in adjacent units as illustrated below.





Several examples of these microblades are illustrated below.




Figure 64. Selected Microblade Fragments, KdVo6-2010. L-R: 2633, 2858, 2640




Figure 65. Selected Microblades, KdVo-6-2010. L-R: 2633, 2721, 2915

A single microblade core fragment (KdVo6:2568) was also recovered from the lower B2 in the SW site quadrant as well (labeled C in the distribution map above in Unit S14W14). It is of a grey chert similar to several of the microblade fragments and illustrated below.





Figure 66. KdVo6:2568 Microblade Core Fragment / Tablet, S14W14, B2 Stratum

Large Blade or Blade-Like Lithic Artifacts

Four pieces that can be considered Blades or Blade-like artifacts were recovered at the Little John site in 2010. All were recovered in the SW site quadrant (West Lobe); one from the late Pleistocene Loess stratum, two from the low B2/Loess stratum, and one from the B2 stratum. Their raw material and metric characteristics are presented in the Table below.

Group Label Label	Blades (All)			
Raw Material	Blade Metrics Length (mm)	Width (mm)	Thickness (mm)	Cortex
chert				
2845	30.4	8.93	6.84	0
2855	8.93	3.29	0.65	0
jaspar				
2703	81.09	28.84	7.7	25
obsidian		0000000000	1.31.51	
2590	54.85	21.88	7.4	25

Table 12. Large Blade Raw Material and Metrics, KdVo6-2010





Figure 67. KdVo6:2590, Obsidian Blade, S12W19, Base of B2 Stratum

KdVo6:2590 is a large Blade-like edge modified flake struck from Wiki Peak obsidian. The high dorsal ridge bears a flake scar forming two arrises, while the proximal left dorsal surface retains primary cortex. The right and distal margins are edge modified by use.




Figure 68. KdVo6:2703, Retouched Jasper Blade, S13W13, Loess Stratum

KdVo6:2703 is a retouched Blade made on a dark red jasper found in Unit S13W13 in the Loess stratum at 14 cm below surface datum. The dorsal surface has two principal arrises, one along the left margin and one down the center forming a shallow dorsal ridge. Short, direct, stepped unifacial retouch is found along the left, distal, and right margins, each edge holding different angles: the right margin at 25 degrees, the left margin at about 40 degrees, and the steep distal margin at about 80 degrees.





Figure 69. KdVo6:2845, Blade-like Flake on Chert, S12W13, B2 Stratum

KdVo6: 2845 is a Blake-like Flake on grey chert from Unit S12W13 in the B2 stratum that is included in this category on the basis of its high dorsal ridge. There is modest use wear along the incurvate right margin.

Scrapers

Seven Scrapers were collected at Little John in 2010. Six of the Scrapers were found in the B2 and one in the B1 strata. Their raw material and metric characteristics are summarized in the Table below, followed by illustrations and descriptions of a selection of these artifacts.

Group Label	Scrapers	
Label	(All)	

Raw Material	Scraper Metrics Length (mm)	Width (mm)	Thickness (mm)	Cortex
andesite				
2920	109.69	117.91	42.74	75
basalt				
3031	43.9	42	249	50
2529	95.43	43.45	9.74	0
chert				
2636	31.37	37.98	4.94	0
2720	15.49	13.13	3.83	0
2797	18.84	14.83	3.8	0 0
jaspar				
2672	15.98	13.16	2.58	0
obsidian				
2607	51.56	2.5	19.11	25
2705	27.69	19.06	27.83	0
other		02 02 00		
3087	50.56	40.15	15.14	50

Table 13. Raw Material and Metric Characteristics of Scrapers, KdVo6-2010





Figure 70. KdVo6:2607, Scraper / Plane on Obsidian Flake Core, Unit S16W17, B2 Straum

KdVo6:2607 is a Scraper / Plane on an irregular flaked core of Wiki Peak obsidian, recovered from the B2 stratum in Unit S16W17. The piece is flaked around its entire circumference from multiple angles and exhibits one flat surface which holds a series of parallel steep retouch flake scars along one edge.







KdVo6:2705 is a Multi-edged Thumbnail Scraper with retouch along almost the entire circumference of the piece recovered from the bottom of the B2 / top of Loess interface in Unit S16W15 made on Wiki Peak obsidian. The right and distal margins are steep-edged (c. 65 degree angle), while the left margin is shallow (c. 35 degree angle).

The right and left margins bear bifacial retouch, although the left margin is more extensive and regular along the ventral surface than the right. A large flake removed from the dorsal surface below the median ridge provides a convenient concavity for the right thumb.

This piece is remarkably similar in form to another Multiple-Edged Thumbnail Scraper made on fine grained black chert (KdVo6:2165). Recovered in 2009 from the adjacent Unit S15W16, at a similar depth of the top of the Loess stratum, and associated with a black chert Projectile Point (KdVo6:2159) also from the top of the Loess stratum, the three artifacts likely represent the same occupation at the top of Loess level.











Figure 72. KdVo6:2159 (Top R) and KdVo6:2165, S15 W16





KdVo6:2636 is a small End Scraper fashioned on a distal broken flake of dark brown chert recovered from Unit S13W14 in the middle of the B2 stratum at a depth of 7 cm below surface. The flake is thin with a series of shallow (c. 40 degrees) parallel unifacial retouch scars on the dorsal surface forming the scraping edge.

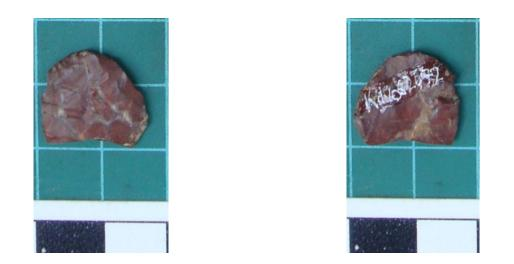


Figure 74. KdVo6:2672, End Scraper on Jasper Flake, S14W13, B2 Stratum

KdVo6:2672 is a small End Scraper on a distal broken jasper flake recovered from Unit S14W13 in the B2 stratum. Similar to the previous specimen, it bears a series of shallow (c. 40 degrees) parallel unifacial retouch scars on the dorsal surface to form the scraping edge. Their similarity suggests the same or closely related individuals may have made the two specimens during the same time period.



Figure 75. KdVo6: 2711/2841/2710, Large Side Scraper on Basalt Blade-like Flake, S13W13, Loess Stratum (West Lobe)

Finally, the artifact shown above is comprised of three refitted pieces all recovered from Unit S13W13. Two (KdVo6:2710 and 2711) were found in the Loess stratum while the other (2841) was found at the base of the B2 stratum. There is a strong central arris running the length of the refitted artifact and the sides are roughly parallel, giving it a large blade-like appearance. The left margin bears both large and small unifacial retouch scars on the dorsal surface from the proximal base to near the distal end, forming a shallow angle of c. 35 degrees.



Figure 76. KdVo6:2615 in situ, Vertically Inclined from Loess into B2

I believe the entire artifact is properly assigned to the Loess stratum as part of the Chindadn assemblage at Little John. This is further supported by the recovery of additional thick basalt flakes from what appears to be the same source material, some bearing retouched margins and / or cortex, from the Loess stratum in other nearby units in the West Lobe, such as KdVo6:2615, which was vertically inclined into the bottom of the B2 stratum, resting on Loess sediment, in the baulk between Units S15W17 and S15W18.


Flake Debitage and Edge Modified – Retouched – Utilized Flakes

This class of artifact is ubiquitous throughout the site through all levels. Together they account for 78.52 percent of total artifacts recovered in 2010 (see Table 1, above). Their distribution through the levels is uneven, perhaps reflecting intensity of site use at different time periods. Within this artifact category five were surface or un-assignable finds, thirty-nine (4.5%) were recovered from the Late Prehistoric Strata (O/A, B1, and Ash horizons), six hundred and eighty-one (78.2%) were recovered from the Holocene B2 horizon, and the remaining one hundred and forty-five from the Late Pleistocene horizons (16.6%).

Edge Modified – Retouched – Utilized Flakes usually consist of larger secondary waste flakes produced in the manufacture of more formal tools that have been subsequently utilized, producing characteristic irregular flake scars along one or more edges during their expedient use as slicing, cutting, or scraping implements. Less often they exhibit deliberate secondary modification in the form of semi - to regular retouch along one or more edges to facilitate more specific use, although the two categories of edge modification cross-grade into each other making it sometimes difficult to determine whether the modification was the product of utilization or deliberate retouching. Flake Debitage is comprised of primary (cortical) and secondary waste flakes discarded in the manufacture of formal tools. Some examples of these artifact forms recovered in 2010 are presented below.



Figure 77. KdVo6:2567, Edge Modified Flake on Grey Chert, S14W14, B2 Stratum






Figure 78. KdVo6:2596, Edge Modified Flake on Grey Chert, S12W19, B2 Stratum



Figure 79. Edge Modified Flakes, L: KdVo6:2730, S13W19, B2 R: KdVo6:2899, N9W9, B2





Figure 80. KdVo6:2878, Unifacial Retouched Flake, S15W13, B2 Stratum KdVo6:2878 is a large light and dark mottled grey chert broken Flake that has steep short, direct, stepped steep retouch along the left distal margin; it may be a fragment of a larger scraper.



Figure 81. KdVo6:2656, Spall on Grey Chert, S14W13, B2 Stratum

KdVo6:2656 is a grey chert spall-like flake with parallel margins. Although Micro-bladelike it lacks a dorsal aris and its rectangular outline in plane view is contrary to the triangular outline expected of a Burin Spall. Nevertheless it showes extensive edge modification along its right margin.





Figure 82. KdVo6:2837, Lot of Basalt Debitage Waste Flakes, S13W13, B2 Stratum





Figure 83. KdVo6:2815, Obsidian Thinning Flake, S11W13, Loess Stratum





Figure 84. KdVo6:2972, Lot of Grey Chert Flakes, S16W15, Loess Stratum





Figure 85. KdVo6:2973, Lot of Basalt Flakes, S16W15, Loess Stratum

KdVo6:2972 and 2973 are two lots of Grey Chert and Basalt Flakes some of which show edge-modification from use as expedient cutting tools. They were recovered from Unit S16W15 from within the Loess Stratum and are part of the West Lobe Chindadn assemblage.




Figure 86. KdVo6 Flakes from the East Lobe Paleosol Complex Strata, N15W2 (3114 - 15, 3117 - 19)

KdVo6:3114, 15, 17, 18, and 19 are a series of five flakes recovered from the East Lobe Middle Paleosol Complex stratum at depths below surface between 72 and 77 cm in Unit N15W2. Four are on chert and one (3118) is basalt. KdVo6:3114 (top in the photo above) also bears a channel scar along the midline of the dorsal surface. All can be classified as reduction or sharpening flakes.

Pebble / Cobble Tools – Hammer Stones / Choppers / Split Pebbles / Anvils / Scraper Planes

This class of artifact is ubiquitous across the Little John site, consisting of cortical pebbles and cobbles presumably used for shaping or flaking other stone and breaking bone for marrow extraction, producing bone slivers for further working into a variety of tools, use as boiling stones in organic baskets to cook a variety of food, split cobbles and pebbles for chopping wood and bone and other expedient uses, that are often immediately discarded, flat-sided or split cobbles for use as a stable base for flaking stone or breaking bone, and planing wood and bone.

Hammer Stones are recognized on the basis of morphological characteristics of a crushed and / or punctate surface along the margin or one surface and of a size and shape to be held comfortably in the hand. Split Cobble Tools might be used as a Chopper or as a primary hide scraping tool (the *Thii Cho*). Split Pebbles are generally produced by Bipolar Percussion, resulting in a sharp cutting edge along the circumference of the artifact and percussive crushing at either end. Anvils are large dense cobbles with one flat surface that can be buried level with the ground surface and serve as a stable solid platform for percussive flaking of other stones. Scraper planes are large cobbles split to produce a flat surface at one end of which will be found steep unifacial retouch in order to provide a planning edge to flatten wood or bone. The strength of their designation as artifacts is further supported by their close association with unequivocal artifacts, flake debitage, spirally fractured bone, or other features (Andrefsky 2005, Kooyman 2000, Odell 2003).

These artifacts are common throughout all Paleolithic assemblages, but are generally found at higher rates within Late Prehistoric and mid-Holocene assemblages in the Northwest Subarctic that are thought to have used higher percentages of bone projectiles within their tool kit (Workman 1978). They are often found in clusters that can be described as work station features. At the Little John site they are found through all levels. Some examples encountered in excavations in 2010 follow.

KdVo6:2548, 2550, 2554, 2555, 2556 were all recovered from Unit S14W14 in the West Lobe from the B1 stratum from Feature 2010-02. This pebble / cobble compex consists of several Hammer Stones / Anvils / Boiling Stones, a number of which are illustrated below. Their in situ relationship is illustrated above in discussion of Feature 2010-02.





Figure 87. KdVo6:2548 Cobble Hammer Stone, S14W14, B1 Stratum





Figure 88. KdVo6:2550, Cobble Hammer Stone, S14W14, B1 Stratum



Figure 89. KdVo6:2554, Cobble Anvil / Hammer Stone, S14W14, B1 Stratum



Figure 90. KdVo6:2555, Cobble Hammer Stone / Boiling Stone, S14W14, B1 Stratum





Figure 91. KdVo6:2556, Cobble Anvil / Hammer Stone, S14W14, B1 Stratum

KdVo6:3047, 3048, 3049, 3050, 3051, 3052, illustrated below, were all recovered from Unit N19W12 in the B2 stratum.





Figure 92. KdVo6:3047, Anvil Stone / Boiling Stone, N19W12, B2 Stratum



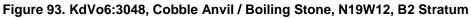









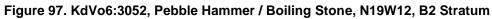
Figure 94. KdVo6:3049, Cobble Hammer / Anvil Stone, N19W12, B2 Stratum



Figure 95. KdVo6:3050, Pebble Hammer / Boiling Stone, N19W12, B2 Stratum

Figure 96. KdVo6:3051, Cobble Hammer / Boiling Stone, N19W12, B2 Stratum





KdVo6: 2648, 2649, 2650, and 2651, illustrated below, were all recovered from Unit S13W14 in the lowest Loess Stratum associated with the Chindadn assemblage.



Figure 98. KdVo6:2648, Hammer Stone, S13W14, Loess Stratum



Figure 99. KdVo6: 2649, 2650, 2651, Hammer / Anvil / Boiling Stones, S13W14, Loess Stratum

KdVo6:2648 – 2651 represent four fist-sized cobble Hammer / Anvil / Boiling Stones recovered from Unit S13W14 in the Loess stratum. KdVo6:2648 is a Hammer / Anvil Stone heavily punctated at one end and side and less so along the remaining margins. KdVo6:2649 is crushed and battered at one end, perhaps as a result of its use as a hammer, and its surface is covered with a fine organic greasy matrix, common on boiling stones; KdVo6:2651 has similar morphology. Finally, KdVo6:2650 has an extensive punctate surface on one side and along the margins of the piece and less so on the other side.

Historic Remains

A limited amount of historic remains were recovered at the Little John site in 2010, consisting of two .30-30 caliber bullet shells, a wooden stake, and a pork chop bone, all in the O/A horizon in the West Lobe.





Figure 100. KdVo6-2010 Historic Remains

CONCLUDING REMARKS

Our work at the Little John site in 2010 has continued to expand the archaeological data set related to the prehistory of the Yukon – Alaska borderlands. The addition to the field crew of Michael Grooms who has taken on a more detailed geoarchaeological study of the Little John site for his Ph.D. dissertation under the direction of Dr. E. J. Dixon of the University of New Mexico is a welcome new resource to our efforts to analyze this arena of data from the site; we look forward to Mr. Grooms contributions over the next few years and express our gratitude to EJayD for his generous support of our efforts. Our efforts to recruit additional graduate participation in the further excavation and, more importantly, the analysis of the various data sets our work is generating is a major priority for the project in the immediate years ahead.

In conclusion I can only reiterate my appreciation to the *Dineh* of the Borderlands, the students, interns, and local volunteers, my colleagues, and Yukon College for their continued support of our efforts to reveal further the material cultural evidence of the history of human occupation in this most westerly region of Canada that holds the story of our country from the first arrival of humans to our contemporary times.

REFERENCES

Ackerman, R.E.

2001 Spein Mountain: A Mesa Complex Site in Southwestern Alaska. *Arctic Anthropology*, 38(2):81-97.

Alexander, H.L.

1987 *Putu: A Fluted Point Site in Alaska*. Department of Archaeology, Simon Fraser University Publication No. 17. SFU Press, Burnaby.

Anderson, D. D.

- 1968a A Stone Age Campsite at the Gateway to America. Scientific American, 218(6), 24-33.
- 1968b *Early Notched Point and Related Assemblages in the Western American Arctic*. Paper presented at the 67th Annual Meeting of the American Anthropological Association, Seattle, WA. Typesrcipt.
- 1970a Akmak: An Early Archeological Assemblage from Onion Portage, Northwest Alaska. Acta Arctica Fasc. 16.
- 1970b Microblade Traditions in Northwestern Alaska. Arctic Anthropology, 7(2), 2-16.

Andrefsky, W.

2005 *Lithics: Macroscopic Approaches to Analysis* (2nd Edition). Cambridge Manuals in Archaeology. Cambridge University Press, Cambridge.

Bever, M.R.

- 2001 Stone Tool Technology and the Mesa Complex: Developing a Framework of Alaska Paleoindian Prehistory. *Arctic Anthropology*, 38(2):98-118.
- 2006 Too Little, Too Late? The Radiocarbon Chronology of Alaska and the Peopling of the New World. *American Antiquity* 71:595-620.

Bigelow, N.H. and W.T. Powers

1994 New AMS dates from the Dry Creek Paleoindian Site, Central Alaska. *Current Research in the Pleistocene* 11:114-116.

Bostock H. S.

1965 Notes on Glaciation in Central Yukon Territory. *Geological Survey of Canada, Paper 65-36*. Queen's Printer, Ottawa.

Bureau of Indian Affairs [BIA].

- 1993a *Report of Investigation for Nach'etay Cheeg.* BLM AA-11784A. Ahtna, Inc. Anchorage: BIA ANCSA Office.
- 1993b Report of Investigation for Chisana Native Graves. Ahna, Inc. BLM AA-11715. Anchorage: BIA ANCSA Office.
- 1995a *Report of Investigation for Camp Creek*. BLM AA-10714H. Ahtna, Inc. Anchorage: BIA ANCSA Office.
- 1995b *Report of Investigation for Dit'aan Cheeg.* Ahtna, Inc. BLM AA-11783B. Anchorage: BIA ANCSA Office.

- 1996a *Report of Investigation for Tthiixaa' Cheeg.* BLM F-22390A. Ahtna, Inc. Anchorage: BIA ANCSA Office.
- 1996b *Report of Investigation for Nabesna Bar*. Ahtna Inc. BLM AA-10714I. Anchorage: BIA ANCSA Office.

Campbell, J. M.

1968 The Kavik Site of Anaktuvuk Pass, Arctic Alaska. Anthropological Papers of the University of Alaska 14:32-42. Fairbanks: UAF Press.

Carlson, C. C.

1979 The Early Component at the Bear Cove Site, BC. *Canadian Journal of Archaeology* 3:177-94.

Carlson, R.L.

- 1996a Introduction to Early Human Occupation in British Columbia. In Early Human Occupation in British Columbia, edited by R.L. Carlson and L. Dalla Bona, UBC Press, pp. 3-10.
- 1996b Early Namu. In *Early Human Occupation in British Columbia*, edited by R.L. Carlson and L. Dalla Bona, UBC Press, pp. 83-102.
- 2004 The Northwest Coast Pre-Microblade Horizon and the Nenana Complex. Paper Presented at the 31st Meeting of the Alaska Anthropological Association, Whitehorse.
- 2008 The Rise and Fall of Native Northwest Coast Cultures. *Journal of North Pacific Prehistory* Vol. II edited by Jim Cassidy. Pp: 93-121.

Cinq-Mars, J. and R. Gotthardt

1998. Extending the geographical and implicative ranges of the Nenana Complex. Notes on recent finds from Poulton Station, north-western Ogilvie Mountains, Yukon. Paper presented at the 1998 meetings of the Canadian Archaeological Association, Victoria, British Columbia.

Cinq-Mars, J. & R. E. Morlan

1982 Ancient Beringians: Human Occupations in the Late Pleistocene of Alaska and the Yukon Territory. In D. M. Hopkins, J. V. Matthews Jr., C. E. Schweger, & S. B. Young (Eds.), *Paleoecology of Beringia*. New York: Academic Press.

Clark, D. W.

- 1983. Is There a Northern Cordilleran Tradition? Canadian Journal of Archaeology, 7, 23-48.
- 1991a. Western Subarctic Prehistory. Ottawa: Canadian Museum of Civilization.
- 1991b. The Northern (Alaska-Yukon) Fluted Points. In Robson Bonnichsen & Karen Turnmire (Eds.), *Clovis: Origins and Adaptations* (pp.35-48). Centre for the Study of the First Americans: Corvallis, OR.
- 1992. The Archaic in the Extreme Northwest of North America. *Revista de Arqueologia Americana*, 5, 74-99.

Clark, D. W., R. M. Gotthardt, & P. G. Hare

1999. *Microblade Complexes and Traditions in the Interior Northwest as Seen from the Kelly Creek Site, West-Central Yukon*. Whitehorse: Heritage Branch, Government of Yukon.

Clark, D. W. & R. E. Morlan

1982. Western Subarctic Prehistory: Twenty Years Later. *Canadian Journal of Archaeology*, 6, 79-83

Cook, J.P.

- 1969. Early Prehistory of Healy Lake, Alaska. Ph.D. dissertation. Department of Anthropology, University of Wisconsin - Madison.
- 1996. Healy Lake. In *American Beginnings: The Prehistory and Paleoecology of Beringia*, edited by F.H. West, University of Chicago Press, pp. 323-327.

Crossen, K. D.R. Yesner, and N. A. Easton

2010 Geoarchaeological And Zooarchaeological Correlates Of Eastern Beringian Lithic Assemblages. In Ted Goebel and Ian Buvit (eds.), *From the Yenisei to the Yukon: Interpreting Lithic Assemblage Variability in Late Pleistocene/Early Holocene Beringia*. Center for the Study of the First Americans, Texas A&M University Press, College Station, Texas.

Denton, G. H.

1974. Quaternary Glaciations of the White River Valley, Alaska, with a Regional Synthesis for the Northern St. Elias Mountains, Alaska and Yukon Territory. Geological Society of America Bulletin Vol. 85:871-892.

Derry, D. E.

1975 Later Athapaskan Prehistory: a migration hypothesis. *The Western Canadian Journal of Anthropology*. 5(3-4):134-147.

Dilley, T. E.

1998. Late Quaternary Loess Stratigraphy, Soils, and Environments of the Shaw Creek Flats Paleoindian Sites, Tanana Valley, Alaska. Ph.D. Dissertation, Department of Geosciences, University of Arizona.

Dixon, E. J.

1999. Bones, Boats, and Bison: Archeology and the First Colonization of Western North American Albu. Albuquerque: University of New Mexico Press.

Dobrowolsky, H.

1997. White River First Nation Land Use and Occupancy Study. Final Report to the White River First Nation, September 1997.

Easton, N. A.

- 2002a. Final Report on Archaeological Investigations within the White River First Nation's Territory (1994 & 2001). Submitted to the White River First Nation, Yukon Heritage Branch, and Archaeological Survey of Canada (Archaeological Survey of Canada Permit # 94-4ASR [1994] and Yukon - Canada Archaeological Sites Regulation Permit # 01-15ASR [2001]).
- 2003 Eight Part Series on 2003 Field School in the Yukon News: "Unearthing Culture: A Field Guide", 9 June, p. 3; "Anthropology Students Get Their Hands Dirty", 20 June, p. 22; "Potlatch Serves as Initiation Ceremony for Student Anthropologists", 25 June, p. 20; "Ultimately, Archaeologists Have to Dig a Hole", 27 June, p. 25; "Tall Tales and Truth

With Joseph Tommy Johnny", 9 July, p. 16-17, "Site Selection is a Science", 11 July, p. 20-21, "Students Travel in Recent Past", 8 Sept, p. 16, "The Present Sheds Light on the Past", 22 Sept, p. 10-11.

- 2004 Upper Tanana Plant Names and Cultural Notes Database. Research Manuscript. Northern Research Institute.
- 2005 "2004 Excavations at KdVo-6, a Nenana Complex Site of the Yukon Alaska Borderlands." Paper delivered at the 32nd Annual General Meeting of the Alaska Anthropological Association. Anchorage, Alaska, 11 March 2005.
- 2007a "King George Got Diarrhea": The Yukon Alaska Boundary Survey, Bill Rupe, and the Scottie Screek *Dineh. Alaska Journal of Anthropology*. Vol. 5, No. 1:95-118.
- 2007b The contributions of Richard Lee to the anthropological understanding of the really 'Real' western Subarctic Dineh culture in the twentieth century and the really 'Real' Richard Lee and me. *Before Farming* [online version] 2007/3 article 1.
- 2007c Excavations at the Little John Site (KdVo-6). Report to the White River First Nation, Yukon Heritage Branch, and Archaeological Survey of Canada. Whitehorse: Northern Research Institute.
- 2008 "It's Hard Enough to Control Yourself; It's Ridiculous to Think You Can Control Animals: Competing Views on the Bush in Contemporary Yukon." *The Northern Review*, No. 29 (Fall): 21-38.
- 2009 Scottie Creek Culture History Project 2009 Field Summary. Scottie Creek Culture History Project Research Manuscript 2009-03. Whitehorse: Northern Research Institute.
- 2010 Archaeological Excavations at the Little John Site (KdVo6) Southwest Yukon Territory, Canada - 2009. Report to the White River First Nation, Yukon Heritage Branch, Archaeological Survey of Canada, and Northern Research Institute of Yukon College. Scottie Creek Culture History Project Research Manuscript 2010-01. Whitehorse: Northern Research Institute.
- nd. Upper Tanana Fieldnotes. 1992 2010.

Easton, N. A., G. MacKay, C. Baker, K. Hermanson, and P. Schnurr.

2004. "Nenana in Canada - 2003 Excavation of a Multi-Component Site (KdVo-6) in the Mirror Creek Valley, Yukon Territory, Canada" Paper delivered at the 31st Annual General Meeting of the Alaska Anthropological Association. Whitehorse, Yukon, 10 April 2004.

Easton, N. A. and G. MacKay.

2007 Early Bifacial Points From the Little John Site (KdVo-6), Yukon Territory, Canada. In R. Carlson (ed.), *Projectile Point Sequences in Northwestern North America*. Burnaby, B.C.: Simon Fraser University Press. Pp. 263-282.

Easton, N. A., G. MacKay, and P. B. Young.

2007 "Archaeological Survey and Excavations of the Yukon - Alaska Borderlands, 2006." Paper delivered at the 34th Annual General Meeting of the Alaska Anthropological Association. Fairbanks, Alaska, March 2007.

Easton, N. A., G. R. MacKay, P. Schnurr, P. B. Young, and C. Baker.

2007 The Little John Site (KdVo-6): A Late Glacial Multi-Component (Nenana - Denali Complex) Site in the Far Southwest of Yukon Territory, Canada. *Current Research in the Pleistocene*. Vol 24:82-84. Easton, N. A., D. R. Yesner, V. Hutchinson, P. Schnurr and C. Baker.

2009 Wisconsin Interstadial(?), Terminal-Pleistocene, and Early-Holocene Radiocarbon Dates from the Little John Site, Southwest Yukon Territory, Canada. *Current Research in the Pleistocene*. Vol. 26: 47-50.

Easton, N. A., G. R. MacKay, P.B. Young, P. Schnurr, and D. Yesner

2011 Chindadn In Canada? Emergent Evidence of the Pleistocene Transition in Southeast Beringia as Revealed by the Little John Site, Yukon. In Ted Goebel and Ian Buvit (eds.), From Yenisei to the Yukon: Explaining Lithic Variability in Late Pleistocene / Early Holocene Beringia. College Station: Texas A&M University. Pp. 289 – 307.

Fagan, B. M.

1987 The Great Journey: The Peopling of Ancient America. London: Thames & Hudson.

Farnell, R., P. G. Hare, E. Blake, V. Bowyer, C. Schweger, S. Greer, & R. Gotthardt.

2005. Multidisciplinary investigations of alpine ice patches in southwest Yukon, Canada: Paleoenvironmental and paleobiological investigations. *Arctic*, 57(3), 247-259.

Fedje, D.W., M.P.R. Magne, and T. Christensen

2005. Test Excavations at Raised Beach Sites in Southern Haida Gwaii and their significance to Northwest Coast archaeology. In *Haida Gwaii: Human history and environment from the time of Loon to the time of the Iron People*, edited by D. Fedje and R. Mathewes. UBC Press, pp. 204-241.

Friend, C., G. Holton and N. A. Easton

2007 "An American-Canadian Traditional Ecological Knowledge Study of the Upper Tanana River Fisheries." Proceedings of Alaska Park Science Symposium 2006 - Park Science in Central Alaska: Crossing Boundaries in a Changing Environment. Alaska Park Science. Vo. 6, Issue 2, (Dec) 2007: 78-82.

Friend, C. G. Holton, C. Brown, N. A. Easton, and M. Koskey

2007 Upper Tanana Subsistence Fisheries Traditional Ecological Knowledge Study, Final Report No. FIS 04-253. U.S. Fish and Wildlife Service, Office of Subsistence Management, Fisheries Resource Management Program. Fairbanks, Alaska.

Gillespie, T.

2006 Field Narrative for Upper Tanana – Tetlin Refuge ANCSA 14 h 1 Investigations. Report to the Tanana Chiefs Conference, Fairbanks. October 2006.

Goebel, T. W.R. Powers and N. H. Bigelow.

1991. The Nenana Complex of Alaska and Clovis Origins. In *Clovis: Origins and Adaptations*, edited by R. Bonnichsen and K.L. Tunmire. Centre for Study of First Americans.

Goebel, T. and L. Pontti.

1992. The Chindadn Point: A New Type Fossil for the Beringian Paleolithic. Paper presented at the 21st Arctic Workshop, Fairbanks, Alaska.

Goebel, T. and N.H. Bigelow

1996. Panguingue Creek. In American Beginnings: The Prehistory and Paleoecology of Beringia, edited by F.H. West. University of Chicago Press, pp. 366-370.

Goebel, T., W.R. Powers, N.H. Bigelow and A.S. Higgs

1996. Walker Road. In American Beginnings: The Prehistory and Paleoecology of Beringia, edited by F.H. West. University of Chicago Press, pp. 356-362.

Goebel, T. & S. B. Slobodin.

1999. The Colonization of Western Beringia: Technology, Ecology, and Adaptations. In R. Bonnichsen and K. L. Turnmire (Eds.), *Ice Age People of North America: Environments, Origins, and Adaptation* (pp. 104-155). Centre for the Study of the First Americans, Corvallis: Oregon State University Press.

Greer, S. C.

1993. Annie Lake: A Southern Yukon Mid-Holocene Cultural Complex. *Canadian Journal of Archaeology*, 17, 26-42.

Gotthardt, R.

1987. Selkirk Indian Band: Culture and Land Use Study. Mss. Selkirk Indian Band.

1990. The Archaeological Sequence in the Northern Cordillera: A Consideration of Typology and Traditions. Occasional Papers in Archaeology No. 1. Heritage Branch, Government of Yukon.

Guthrie, R. D.

1990. Frozen Fauna of the Mammoth Steppe. Chicago: University of Chicago Press.

Hamilton, T.D and T. Goebel

1999. Late Pleistocene Peopling of Alaska. In *Ice Age Peoples of North America: Enivironments, Origins, and Adaptations of the First Americans*, edited by R. Bonnichsen and K.L. Turnmire. Centre for the Study of First Americans.

Hammer, T. J. and H. Dobrowolsky

2001 Tr'ochëk – the Archaeology and History of a Han Fish Camp. Dawson: Tr'ondëk Hwëchin.

Hare, P.G.

1995. Holocene Occupations in the Southern Yukon: New Perspectives from the Annie Lake Site. Whitehorse: Heritage Branch, Government of the Yukon.

Hare, P. G., S. Greer, R. Gotthardt, R. Farnell, V. Bowyer, C. Schweger, & D. Strand.

2004. Ethnographic and Archaeological Investigations of Alpine Ice Patches in Southwest Yukon, Canada. *Arctic*, 57(3), 260-272.

Hare, P. G. & T.J. Hammer.

1997. *New Data for a Late Persistence of Microblades in the Yukon*. Paper presented at the 24th Annual Meetings of the Alaska Anthropological Association, Whitehorse, Yukon.

Heffner, T..

- 2000. *Final Report for Permit #99-4ASR*. Submitted to White River First Nation and Yukon Heritage Branch.
- 2002. KaVn-2: An Eastern Beringian Tradition Archaeological Site in West-Central Yukon Territory, Canada. Whitehorse: Heritage Branch, Government of the Yukon.

Hoffecker, J.F.

- 1996. Moose Creek. In *American Beginnings: The Prehistory and Paleoecology of Beringia*, edited by F.H. West. University of Chicago Press, pp. 363-365.
- 2011 Assemblage Variability in Beringia: The Mesa Factor. In Ted Goebel and Ian Buvit (eds.), *From Yenisei to the Yukon: Explaining Lithic Variability in Late Pleistocene / Early Holocene Beringia*. College Station: Texas A&M University. Pp. 165-178.

Hoffecker, J.F., W.R. Powers and T. Goebel

1993. The Colonization of Beringia and the Peopling of the New World. Science 259:46-53.

Hoffecker, J.F, W. R. Powers, and N. Bigelow

1996. Dry Creek. In *American Beginnings: The Prehistory and Paleoecology of Beringia*, edited by F.H. West, University of Chicago Press, pp. 343-352.

Hoffecker, J.F. and S.A. Elias

2007. Human Ecology of Beringia. Columbia University Press.

Holmes, C.E.

- 1996. Broken Mammoth. In *American Beginnings: The Prehistory and Paleoecology of Beringia*, edited by F.H. West, University of Chicago Press, pp. 312-318.
- 1998 New Data Pertaining to Swan Point, the Oldest Microblade Site Known in Alaska. *Current Research in the Pleistocene*, 15:21-22.
- 2001. Tanana River Valley Archaeology Circa 14,000 to 9000 BP. Arctic Anthropology 38(2): 154-170.
- 2008 The Taiga Period: Holocene Archaeology of the Northern Boreal Forest, Alaska. *Alaska Journal of Anthropology*, 6(1-2):68-81.
- 2011 The Beringian and Transitional Periods in Alaska: Technology of the East Beringian Tradition as Viewed from Swan Point. In Ted Goebel and Ian Buvit (eds.), *From Yenisei to the Yukon: Explaining Lithic Variability in Late Pleistocene / Early Holocene Beringia*. College Station: Texas A&M University. Pp. 179-191.

Holmes, C.E., R. VanderHoek, and T. E. Dilley

1996. Swan Point. In American Beginnings: The Prehistory and Paleoecology of Beringia, edited by F.H. West, University of Chicago Press, pp. 319-323.

Hosley, E. H.

- 1981a. Environment and Culture in the Alaska Plateau. In June Helm (Ed.), *Handbook of the North American Indian, Vol. 6, Subarctic* (pp. 533-545).Washington: Smithsonian Institution.
- 1981b. Intercultural Relations and Cultural Change in the Alaska Plateau. In June Helm (Ed.), *Handbook of the North American Indian, Vol. 6, Subarctic* (pp. 546-555).Washington: Smithsonian Institution.

Hughes, O. L., N. W. Rutter and J. J. Clague

1989. Yukon Territory. In Chapter One of *Quaternary Geology of Canada and Greenland*, edited by R. J. Fulton. Geological Survey of Canada, Geology of Canada, No. 1:58-62.

Hutchinson, V., N.A. Easton, G. MacKay, P.B. Young

2007. Faunal Remains From the Little John Site (KdVo-6): An Early Holocene Assemblage from the Yukon - Alaska Borderlands. Paper presented to the Alaska Anthropology Association, Fairbanks, Alaska.

Ives, J. W.

- 1990 A Theory of Northern Athapaskan Prehistory. Calgary: University of Calgary Press.
- 2003 Alberta, Athapaskans and Apachean Origins. In J. W. Brink and J. F. Dormaar (Eds.), Archaeology in Alberta: A View from the New Millenium. Medicine Hat: Archaeological Society of Alberta, pp. 256-289.

Johnson, F.

1946. An Archeological Survey Along the Alaska Highway, 1944. *American Antiquity*, 11, 183-186.

Johnson, F. & H. M. Raup.

1964. *Investigations in the Southwest Yukon: Geobotanical and Archeological Reconnaissance*. Arctic Institute of North America [Technical Paper No. 11].

Kari, J. and B. A. Potter

2010 The Dene-Yeniseian Connection. Anthropological Papers of the University of Alaska. New Series, Vol. 5 (1-2). Fairbanks.

Krinsley, D. B.

1965. Pleistocene Geology of the Southwest Yukon Territory, Canada. *Journal of Glaciology* Vol. 5:385-397.

Kooyman, B. P.

2000 Understanding Stone Tools and Archaeological Sites. University of Calgary Press, Calgary.

Kunz, M.L., M. Bever, and C. Adkins

2003 The Mesa Site: Paleoindians above the Arctic Circle. BLM-Alaska Open File Report 86. http://www.blm.gov/pgdata/etc/medialib/blm/ak/aktest/ofr.Par.6519.File.dat/ofr86.pdf

Kunz, M.L. and R.E. Reanier

- 1994 Paleoindians in Beringia: Evidence from Arctic Alaska. Science 263:660-662.
- 1996 The Mesa Site, Iteriak Creek. In *American Beginnings: The Prehistory and Paleoecology of Beringia*, edited by F.H. West. University of Chicago Press, pp. 497-504.

Leblanc R. J. & M. J. Wright.

1990. Microblade Technology in the Peace River Region of Northwestern Alberta. *Canadian Journal of Archeology*, 14, 1-11.

Lively, R.A.

1996. Chugwater. In American Beginnings: The Prehistory and Paleoecology of Beringia, edited by F.H. West. University of Chicago Press, pp. 308-311.

Lerbekmo, J. F. and J. A. Westgate

1975. New Data on the Character and History of the White River Volcanic Eruption, Alaska. In *Quaternary Studies*, edited by R. P. Suggate and M. M. Cresswell, pp. 203-209.

Lewis, D. W. & D. McConchie.

1994a. Practical Sedimentology. Chapman and Hall, New York.

1994b. Analytical Sedimentology. Chapman and Hall, New York.

MacNeish, R. S.

- 1962 Recent Finds in the Yukon Territory of Canada. In Prehistoric Cultural Relations between the Arctic and Temperate Zones of North America. *Arctic Institute of North America Technical Paper No. 11*, 20-26.
- 1964. *Investigations in Southwest Yukon*. Robert S. Peabody Foundation for Archeological Excavations, Comparisons, and Speculations, Andover, MA: Phillips Academy

Matson, R.G.

1996. The Old Cordilleran Component at the Glenrose Cannery Site. In *Early Human* Occupation in British Columbia, edited by R.L. Carlson and L. Dalla Bona, pp. 111-122.

Matson, R.G. and M.P.R. Magne

2007 Athapaskan Migrations: The Archaeology of Eagle Lake, British Columbia. Tucson: University of Arizona Press.

MacIntosh, G.

1997. Paleoecology of the Scottie Creek District, Beaver Creek, Yukon. Masters of Science Thesis. Department of Geology. University of Alaska – Fairbanks.

Mitchell, D. and D.L. Pokotylo

1996 Early Period Components at the Milliken Site. In *Early Human Occupation in British Columbia*, edited by R.L. Carlson and L. Dalla Bona, UBC Press, pp. 65-82.

Moberly, C.M.

1991 The Campus Site: A Prehistoric Camp at Fairbanks, Alaska. University of Alaska Press.

Moodie, D.W. & A. J. W. Catchpole.

1992 Northern Athapaskan Oral Traditions and the White River Volcano. *Ethnohistory*, 39, 2, 148-171.

Morlan, R.E.

1973 The Later Prehistory of the Middle Porcupine Drainage, Northern Yukon Territory. National Museum of Man Mercury Series, Archaeological Survey of Canada Paper No. 11. Ottawa: Queen's Printer.

Morlan R. & J. Cinq-Mars.

1982 Ancient Beringians: Human Occupation in the Late Pleistocene of Alaska and the Yukon Territory. In Hopkins D., J. Matthews, C. Schweger, & S. Young (Eds.), *Paleoecology of Beringia*, (pp. 353-381). New York: Academic Press.

Morrison, D. A.

1987 The Middle Prehistoric Period and the Archaic Concept in the Mackenzie Valley. *Canadian Journal of Archaeology*, 11, 49-74.

Nadasdy, P.

2007 The Gift in the Animal: The Ontology of Hunting and Human-Animal Sociality. American Ethnologist, 34, 1, 25-43.

Nakazawa, J.

2005 Refitted Material and Consideration of Lithic Reduction Sequence among Microblade Assemblages: A View from the Okushirataki-1 Site, Hokkaido, Northern Japan. Asian Perspectives, Vol. 49, No. 2: 332-347.

Odell, G. H.

2003 *Lithic Analysis*. Manuals in Archaeological Method, Theory, and Technique. Springer Press, New York.

Oswald, E. T. & J. P. Senyk.

1977 *Ecoregions of Yukon Territory*. Canadian Forest Service, Pacific Forestry Research Centre, Report BC-X-164. Vancouver: Fisheries and Environment Canada.

Pearson, G.A.

1999. Early Occupations and Cultural Sequence at Moose Creek: A Late Pleistocene Site in Central Alaska. *Arctic* 52:332-345.

Pewe, T. L.

1975. Quaternary geology of Alaska: US Geological Survey Professional Paper 835.

Pewe, T. L. & R. D. Reger (eds.).

1983. Guidebook to permafrost and Quaternary geology along the Richardson and Glenn Highways between Fairbanks and Anchorage. Guidebook 1. Fourth International Permafrost Conference. Fairbanks. Alaska Division of Geological and Geophysical Surveys.

Potter, B.A.

2005. Site Structure and Organization in Central Alaska: Archaeological Investigations at Gerstle River. Ph.D. Thesis, Department of Anthropology, University of Alaska - Fairbanks.

Powers, W. R. and J. F. Hoffecker.

1989. Late Pleistocene Settlement in the Nenana Valley, Central Alaska. *American Antiquity* 54:263-87.

Rampton, V.

- 1971a. Late Pleistocene Glaciations of the Snag-Klutlan Area, Yukon Territory. *Arctic* Vol. 24:277-300.
- 1971b. Late Quaternary Vegetational and Climatic History of the Snag-Klutlan Area, Southwestern Yukon Territory, Canada. *Geological Survey of America, Bulletin* 82: 859-978.

Sheppard, W.L.

- 1999 Archaeological Survey of Areas in and Adjacent to Tetlin National Wildlife Refuge. Report submitted to the U.S. Fish and Wildlife Service, Anchorage, Alaska. Order No. 701819M397. October 1999.
- 2001 Archaeological Testing and Survey in the Upper Tanana Region, Alaska, 2000. Report submitted to the U.S. Fish and Wildlife Service, Anchorage, Alaska. 9 April 2001.
- Sheppard, W.L., A.F. Steffian, D.P. Staley, N.H. Bigelow
- 1991 Late Holocene Occupations at the Terrace Site, Tok, Alaska. Report submitted to the U.S. Air Force Over-the-Horizon Backscatter Radar Program. Arctic Environmental Information and Data Center. Anchorage: University of Alaska.
- Slobodina, N. S. and R.J. Speakman

2008. Source Determination of Obsidian Artifacts from KdVo-6, KeVo-1, and *Taatsaan* Sites. Mss.

Smith, C.A.S., J.C. Meikle & C.F. Roots. (Eds.).

2004. *Ecoregions of the Yukon Territory – Biophysical Properties of a Yukon Landscape*. [PARC Technical Bulletin]. Ottawa: Agriculture and Agri-Food Canada.

Stryd, A.R. and M.K. Rousseau.

1996. The Early Prehistory of the Mid Fraser-Thompson River Area. In *Early Human Occupation in British Columbia*, edited by R.L. Carlson and L. Dalla Bona, UBC Press, pp. 177-204.

Shinkwin, A.D.

1979 Dakah de nin's Village and the Dixthada Site: A Contribution to Northern Athapaskan Prehistory. National Museum of Man Mercury Series, Archaeological Survey of Canada Paper No. 91. Ottawa: Queen's Printer.

Wahl, H. E., D. B. Fraser, R. C. Harvey, and J. B. Maxwell.

1987. Climate of the Yukon. Climatological Studies Number 40. Atmospheric Environment Service, Environment Canada. Ottawa: Canadian Government Publishing Centre.

Walde, K.

- 1991. Archeological Assessment of the Shakwak Highway Upgrading Project, km 1910 to km 1969. Whitehorse: Yukon Heritage Branch.
- 1994. Archeological Salvage Program at KaVn-2, KbVo-1, KbVo-2, and KdVo-3, Alaska Highway, Shakwak Project, Segments 16A, 17A, and 18B, Beaver Creek Area, S.W. Yukon. Whitehorse: Yukon Heritage Branch.

West, F.H.

- 1967. The Donnelly Ridge Site and the Definition of an Early Core and Blade Complex in Central Alaska. *American Antiquity* 32:360-382.
- 1981. The Archeology of Beringia. New York: Columbia University Press.
- 1996a. The Archaeological Evidence. In *American Beginnings: The Prehistory and Paleoecology of Beringia*, edited by F.H. West. University of Chicago Press, pp. 537-564.
- 1996b. Teklanika West. In American Beginnings: The Prehistory and Paleoecology of Beringia, edited by F.H. West. University of Chicago Press, pp. 332-342.
- 1996c. Editor. *American Beginnings: The Prehistory and Paleoecology of Beringia* Chicago: University of Chicago Press.
- West, K.D. and J.A. Donaldson.
- 2002. Resedimentation of the late Holocene White River tephra, Yukon Territory and Alaska. In *Yukon Exploration and Geology*, edited by D.S. Edmond, L.H. Weston and L.L. Lewis. Exploration and Geological Service Division, Yukon Region, Indian and Northern Affairs, Canada, pp. 239-247.

Workman, W. B.

- 1974. First Dated Traces of Early Holocene Man in Southwest Yukon Territory, Canada. *Arctic Anthropology*, 11 (supplemental), 94-103.
- 1978. Prehistory of the Aishihik Kluane Area, Southwest Yukon Territory. Ottawa: National Museums of Canada.

Wright, J. V.

1995. A History of the Native People of Canada. *Canadian Museum of Civilization Mercury Series, Archaeological Survey of Canada Paper, Volume I* (No. 152). Ottawa: Canadian Museum of Civilization.

Yesner, D. R.

1996. Human Adaptations at the Pleistocene – Holocene Boundary (circa 13,000 to 8,000 B.P.) in Eastern Beringia. In L. G. Straus, B. V. Eriksen, J. M. Erlandson, & D. R. Yesner (Eds.), *Humans at the End of the Ice Age: The Archaeology of the Pleistocene-Holocene Transition* (pp. 255-257). New York: Plenum Press.

Yesner, D.R., C.E. Holmes, and K.J. Crossen.

1992. Archaeology and Paleoecology of the Broken Mammoth Site, Central Tanana Valley, Interior Alaska. *Current Research in the Pleistocene* 9:53-57.

Yesner, D.R. and G. Pearson.

2002. Microblades and Migrations: Ethnic and Economic Models in the Peopling of the Americas. In *Thinking Small: Global Perspectives on Microlithization*, edited by Robert G. Elston and Steven L. Kuhn. Archaeological Papers of the American Anthropological Association No.12, pp. 133-161.

D. Yesner, K. Crossen, R. Eagle, and N. A. Easton.

2011 Geoarchaeological And Zooarchaeological Correlates Of Eastern Beringian Assemblages: Insights from the Little John Site, Yukon. In Ted Goebel and Ian Buvit (eds.), From Yenisei to the Yukon: Explaining Lithic Variability in Late Pleistocene / Early Holocene Beringia. College Station: Texas A&M University. Pp. 308-322.



Training The Next Generation of Indigenous Archaeologists at the Little John Site